

0

 \bigcirc

0

8

Council Attachments Page 1

ATTACHMENT 1

Planning Proposal

388 - 392 Lane Cove Road, Macquarie Park Amendments to the Maximum Height and FSR Development Standards

Submitted to the City of Ryde Council On Behalf of STARIN

2 December 2014 = 13637 JBA Urban Planning Consultants Pty Ltd ABN 84 060 735 104 w jbaufban com au North Sydney t + 61 2 9956 6962 • Newcastle t + 61 2 4927 0980

Attachment 1 - 388 to 392 Lane Cove Road, Macquarie Park - Planning Proposal



ITEM 4 (continued)

Options

Council has the option to decide to:-

- proceed with the planning proposal to the next stage (gateway determination and community consultation) as is the recommendation of this report or
- to decide not to proceed. If Council decides not to proceed the applicant can lodge a request with the Department of Planning and Environment for a Pregateway review as described previously in this report.



ITEM 4 (continued)

Pre – Gateway Review

The Environmental Planning and Assessment Regulations 2000 requires council to notify a proponent when the council decides not to prepare a planning proposal. The proponent of the proposed instrument then has 40 days from notification to request a review of the council's decision.

If a Pre – Gateway review is requested the DoPI undertakes an assessment to determine whether the proposal:

1. has strategic merit as it:-

- is consistent with a relevant local strategy endorsed by the Director General or
 - is consistent with the relevant regional strategy or Metro Plan or
- can otherwise demonstrate strategic merit, giving consideration to the
- relevant s117 Direction and other strategic considerations
- 2. has site specific merit and is compatible with the surrounding land uses having regard to:
 - the natural environment,
 - existing uses, approved uses and likely future uses of the land in the vicinity of the proposal
 - The services and infrastructure that are or will be available to meet the demands arising from the proposal and any proposed financial arrangement for infrastructure provision.

If the DG determines that the prosed instrument does not qualify for review the department notifies the proponent and council. If the review request progresses the proposed instrument is referred to the regional panel/PAC. A recommendation is provided to the Minister. The Minister will make the final decision with respect to the proposed instrument.

If the Minister decides to proceed with the PP:-

- The Council may be requested to submit a pp to the Gateway within 40 days, or
- The Minister may consult with the General Manager of the council to discuss the possibility of changing the relevant planning authority to the DG of the Department (or other body)

Policy Implications

It is considered that the PP will not have any policy implications as it is in accordance with the Draft Ryde LEP 2014 (Amendment 1) Macquarie Park



Community Consultation

Under the gateway plan-making process, a gateway determination is required before community consultation on the planning proposal takes place. The consultation process will be determined by the Minister and stipulated as part of the gateway determination.

The Department of Planning's guidelines stipulate at least 28 days community consultation for a major plan, and at least 14 days for a low impact plan.

The applicant has indicated that community consultation is to be done in accordance with 'A Guide to preparing local environmental plans' and that under the guideline a 28 day exhibition period would occur.

As part of the community consultation Council would undertake the following:-

- A public notice in local newspaper(s).
- A notice on the City of Ryde Council website.
- Written correspondence to adjoining and surrounding landowners.

Under the Environmental Planning and Assessment Act 1979 a Voluntary Planning Agreement is required to be exhibited for 28 days by notification in the local media.

It is considered that the PP and the draft VPA should be exhibited together and information provided in both the local media and Council's website.

Critical Dates

Under the Department of Planning and Infrastructures " A guide to preparing local environmental plans" a pre gateway review system exists where by a Proponent can request an independent body review decisions in relation to proposed amendment to LEPs.

A Pre Gateway review;

- may be requested by a proponent if the council has notified them that the request to prepare a planning proposal is not supported or
- the council has failed to indicate it support 90 days after the proponent submitted a request.

The subject Planning Proposal was received by Council on the 2 December 2014. A letter on the 10 December 2014 was sent to the applicant advising that prior to consideration of the PP it would be necessary for a draft Voluntary Planning Agreement to be submitted to Council. The draft VPA in a form satisfactory for Council consideration had not been received at the time of this report. Based on the date of the submission of the PP the 90 day period for determining the proposal finished on the 6 March 2015.



ITEM 4 (continued)

RMS

Starin met with the RMS on 7 November 2014 to discuss the future Planning Proposal, specifically the impact of the widening of Hyundai Drive and potential left in / left out operation of the road. The RMS also indicated its in-principle support for the amendments being considered.

Response

Council has undertaken no consultation with State or Commonwealth public authorities and has not been provided with written evidence of the Departments in principle support to the Planning Proposal. Should the proposal be supported by Council, it is assumed that the Gateway Determination will require consultation with the Roads and Maritime Service.

Financial Implications

Adoption of the options outlined in this report will have no financial impact. Council should note that the lodgement of the planning proposal has been subject to Council's Fees and Charges Schedule to amend Local Environmental Plans.

A draft VPA which proposes the dedication of land for the widening of Hyundai Drive and a cash contribution is still under consideration. The provisions of the VPA will be reported to Council at a later date.

Consultation with relevant external bodies

Internal Consultation

The Planning Proposal was referred to the relevant Council staff for comment on areas relating to traffic and parking, contamination and assessment of the submitted VPA.

Public Works

Council's Traffic Development Engineer advised on the 29 January 2015 that the Planning Proposal is acceptable and that a number of specific issues can be addressed at the DA stage.

Environmental Health

Council's Team Leader Environmental Health advised on the 2 February 2015 that any issues of contamination can be dealt with at the DA stage.

Urban Design Review Panel

The master plan for the site was reviewed by the Urban Design Review Panel (URDP) on the 12 November 2014. The recommendations of the UDRP have been discussed previously in this report.



ITEM 4 (continued)

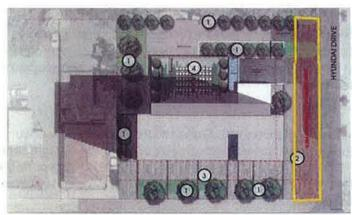


Figure 11((JBA PP – Indicative Design Pages 15)

As part of the development, works to the public domain will be undertaken in accordance with the Macquarie Park Public Domain Manual.

Based on the information submitted in the PP it is considered that adequate regard to the social and economic effects has occurred.

State and Commonwealth interests

Is there adequate public infrastructure for the planning proposal?

Planning Proposal states:- (JBA PP Page 26)

"This proposal seeks to implement the widening of Hyundai Drive to allow for it to be converted into a two street along the length of the site. The road widening is consistent with Council's proposed access network in the MPCPP, which is seen as the key element in dispersing the traffic and reducing congestion within the Macquarie Park Corridor. The Planning Proposal seeks to capture the value of the road dedication in the uplift in development potential across the site.

Response

The details of the area of the land to be dedicated to Council (based on the a survey of Hyundai Drive) and other considerations relating to the provision of infrastructure as a result of the PP will be presented to Council in a report on the VPA at a later date.

What are the views of state and Commonwealth public authorities consulted in accordance with the Gateway determination?

Planning Proposal states:- (JBA PP Page 26) "Department of Planning and Environment Starin met with the Department on 9 October 2014 to discuss the future site specific Planning Proposal. The Department indicated its in-principle support for the amendments being considered.



ITEM 4 (continued)

"Road Network Improvements

A significant benefit of the proposal will be in regards to the dedication of a road reserve in order to widen Hyundai Drive. This will increase the width of Hyundai Drive from the existing single lane traffic flow to a two lane road. This will also enable a lane of parking within the road reserve.

Public Domain Improvements

The existing development on the site does not present well to either Lane Cove Road or Hyundai Drive, with fences around the perimeter of the site. The proposed increase in height and FSR will provide opportunities for public domain improvements which will otherwise not be realised.

Increased Economic Activity

.....The proposal will also increase the supply of short term accommodation within the Macquarie Park Corridor, which will supports other commercial uses within the precinct, making it more desirable for business to locate within the centre.

Increased Vibrancy of the Macquarie Park Corridor

The proposal will contribute to the vibrancy of Macquarie Park by increasing the opportunities for out of hour's activation through the short-term accommodation being provided on the site, and range of complimentary uses such as the cafe and restaurant."

Response

Draft DCP 2014 – Part 4.5 Macquarie Park Corridor As stated previously Council resolved on the 9 December 2014 resolved to endorse Draft DCP Part 4.5 Macquarie Park to be placed on exhibition.

Under the draft DCP which incorporates the adopted Access Network Plan the subject property is identified as adjacent to Hyundai Drive where the widening of Hyundai Drive to 16m is indicated.

The concept plans submitted to Council indicate an area approximately 5.8m wide (see figure 11) is proposed to be dedicated to Council for the road widening of Hyundai Drive to 16m. This represents a total area of land to be dedicated of 275sqm. The exact area to be dedicated to ensure a width of 16m to Hyundai Drive will be determined within the approved VPA based on a survey of Hyundai Drive and the subject land.



ITEM 4 (continued)

7.2 Overshadowing

.....The shadow studies demonstrate that whilst the proposed increase in height will cast additional shadows that largely fall on roads or the roofs of other commercial buildings and will have no adverse environmental impacts. Specifically the shadow does not fall on any existing or proposed public open space areas.

7.3 Traffic

....., a detailed assessment of the impact arising from this planning proposal has been undertaken by Parking and Traffic Consultants Pty Ltd,The report analyses the traffic generation of the existing development, and compares it to the traffic which would be generated by a commercial development on the site under the current FSR control of 2:1, as well as a commercial development on the site including an increase in the FSR to 3:1, and the traffic generation of the future intended serviced apartment use. A summary of the AM peak (worst case) trip generation is provided in **Table 1**

Table 1 - Summary of the AM peak trip generation

Scenario	Trip Rate	AM Peak Trips
Existing	RMS	16
2:1 Commercial	RMS	95
3:1 Commercial	RMS	154
3:1 Serviced Apartments	Survey	31

Noting that the impacts of an increase in 3: 1 were modelled and found to be acceptable as part Council's MPCPP, the results presented in Table 1 demonstrate that the intended future development of the site for serviced apartments, with an FSR of 3:1 would generate significantly less trips in the AM peak than that generated by a commercial development with an FSR of 3: 1."

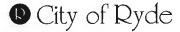
Response

As stated previously the concept plan for the site was reviewed by the Urban Design Review Panel (URDP) on the 12 November 2014. The URDP addressed areas including massing strategy, architectural diversity and building identity. The panel supported the overall direction and architectural treatment of the proposal subject to consideration of some areas that need further design and adjustment at the DA stage.

Council's Traffic Engineers have reviewed the submitted documentation and do not raise any objections to the proposed development subject to further information being provided at the Development Application stage. It should be noted that the proponents have committed to delivering the following infrastructure upgrade:

• The widening of Hyundai Drive to 16m to allow for 2 way movement of traffic

Has the planning proposal adequately addressed any social and economic effects? Planning Proposal states:- (JBA PP Page 25)



Lifestyle and opportunity @ your doorstep

Council Reports Page 63

Direction	Assessment
 6.1 Approval and Referral Requirements (1) The objective of this direction is to ensure the LEP provisions encourage the efficient and appropriate assessment of development. 	The PP is consistent with Direction 6.1 as it will not result in any additional requirement for concurrence, consultation or referral of a development application to a Minister or public authority or identifies development as designated development.
6.2 Reserving Land for Public Purposes Objectives (a) To facilitate the provision of public services and facilities by reserving land for public purposes, and (b) To facilitate the removal of reservations of land for public purposes where the land is no longer required for acquisition.	The proposal does not seek to affect land zoned or reserved for a public purpose.
7.1 Implementation of the Metropolitan Plan Objective (1) The objective of this direction is to give legal effect to the planning principles; directions and priorities for subregions, strategic centre and transport gateways contained in A Plan for Growing Sydney.	As identified elsewhere in this report, it is considered that the proposal is generally consistent with A Plan for Growing Sydney.

Environmental, social and economic impact

Is there any likelihood that critical habitat or threatened species, populations or ecological communities, or their habitats, will be adversely affected as a result of the proposal?

There are no identified threatened species, populations or ecological communities, or their habitats, identified on the site or in the vicinity of the site.

Are there any other likely environmental effects as a result of the planning proposal and how are they proposed to be managed?

Planning Proposal states:- (JBA – PP page 24 - 25) The following have been identified by the applicant as the most relevant environmental effects resulting from the planning proposal:-

"7.1 Built Form

The proposed increase in height and FSR are consistent with the amended built form controls in the MPCPP, and will be consistent with Council's desired built form character for the area.



ITEM 4 (continued)

Is the planning proposal consistent with applicable State Environmental Planning Policies?

It is considered that the PP does not contradict any applicable State Environmental Planning Policies, however further consideration of these Policies will occur with the detailed assessment of the Development Application.

Is the planning proposal consistent with applicable Ministerial Directions (s.117 directions)?

Direction Assessment 1.1 Business and Industrial Zones The proposed changes to floor space and **Objectives** height are considered supportive of this (1) The objectives of this direction are direction. The proposed land use is to: considered complementary and compatible (a) encourage employment growth in suitable the strategic intent of Macquarie Park and the land uses and built form contained within locations, (b) protect employment land in business and it. As such, it is considered that the proposal industrial zones, and (c) support the viability of identified strategic satisfies this direction. centres. 3.4 Integrated Land Use and transport It is considered that the proposed dedication **Objectives** of land to widen Hyundai Drive to allow for (1) The objective of this direction is to better vehicular and pedestrian access ensure that urban structures, building satisfies this direction. forms, land use locations, development designs, subdivision and street layouts achieve the following planning objectives: (a) improving access to housing, jobs and services by walking, cycling and public transport, and (b) increasing the choice of available transport and reducing dependence on cars, and (c) reducing travel demand including the number of trips generated by development and the distances travelled, especially by car, and (d) supporting the efficient and viable operation of public transport services, and (e) providing for the efficient movement of freight

The relevant Section 117 directions are detailed below.



ITEM 4 (continued)

As identified previously, the proposed use as a service apartment is currently permitted in the B3 zone and is considered to be complementary and compatible to the nature of Macquarie Park and its future growth and development. Furthermore, the proposed increases in height and floor space are compatible with the amendment to LEP 2014 through Amendment 1 to encourage the provision of infrastructure to support the growth of the Macquarie Park Corridor.

Is the planning proposal consistent with a council's local strategy or other local strategic plan?

Planning Proposal states:- (JBA – PP page 20 - 21)

The PP addresses The City of Ryde 2025 Community Strategic Plan and Draft City of Ryde Economic Development Plan and states that the PP is considered to be highly compatible with the goals of the both Plans in that it will provide additional public benefits including the widening of Hyundai Drive, lead to the creation of jobs within the Macquarie Park area, complement the offices uses in the Corridor and is located close to public transport.

Response

It is considered that the PP is in accord with the two studies addressed in the PP as well as the two relevant sections of the Local Planning Study 2010 ie the Centres and Corridors Study and Employment Study.

Centres and Corridors Study

The Study states the vision / desired future character for Macquarie Park is that: Macquarie Park will mature into a premium location for globally competitive businesses with strong links to the university and research institutions and an enhanced sense of identity.

The corridor will be characterised by a high quality, well designed, safe and liveable environment that reflects the natural setting with three accessible and vibrant railway station areas providing focal points.

Residential and business areas will be better integrated and an improved lifestyle will be forged for all those who, live work and study in the area.

The proposed changes to floor space and height will not contradict the above vision

The Employment Study - The proposed increases to floor space ratio and height and intended use of the site as a serviced apartment which will support the functioning of other land uses in the Corridor are considered to be in accord with Macquarie Park achieving the employment targets detailed within the employment study.





Figure 10.(A Plan for Growing Sydney page 45)

Some of the priorities identified in The Plan for Macquarie Park include:-

• Work with council to retain a commercial core in Macquarie Park for long-term employment growth.

Council Reports Page 60

- Work with council to concentrate capacity for additional mixed-use development around train stations, including retail, services and housing.
- Support the land use requirements of the Medical Technology knowledge hub.
- Investigate opportunities to deliver a finer-grain road network in Macquarie Park. (A Plan for Growing Sydney page 127)

It is considered that the PP supports these priorities in that:-

- the proposed increase in floor space and height will result in delivery of the infrastructure required for the identified growth in Macquarie Park through satisfying the requirements of the Macquarie Park Access Network Plan and
- the complementary nature of proposed use as a result of the increases to height and FSR ie a serviced apartment uses to office, health and educational uses in the Corridor.

Draft Inner North Subregional Strategy

A key point of the subregional strategy is to ensure that Macquarie Park *'continues to evolve as Australia's leading technology park with jobs growth, further investment and improved public transport accessibility'.*



As stated previously at the time of the submission of the PP the State Government Strategic document *A Plan for Growing Sydney* had not yet been released. This document had previously been known as Draft Metropolitan Plan for Sydney to 2031. It is considered that the material submitted with the PP with respect to the strategic direction of Macquarie Park is still relevant as it addresses the Draft Metro Plan and the adopted Metro Plan that were the basis for the recently released *A Plan for Growing Sydney*.

Planning Proposal states:- (JBA – PP pages 17 - 19)

The PP provides evidence to support that it is consistent with the core goals, objectives and targets of the Metropolitan Plan, Draft Metropolitan Plan for Sydney 2031, NSW Long Term Transport Masterplan and Draft Inner North Subregional Strategy, through supporting job growth, delivering infrastructure and the complementary nature of proposed used to office uses in the Corridor.

Response

The State Government released a *Plan for Growing Sydney* the latest strategic direction with respect to the future growth of Sydney in December 2014. The direction of this document is very much about protection of Strategic Centres such as Macquarie Park. It states"

PRINCIPLE 2: STRONGER ECONOMIC DEVELOPMENT IN STRATEGIC CENTRES AND TRANSPORT GATEWAYS

Sydney's largest and most important hubs for business and employment are 'strategic centres' and Sydney's 'transport gateways'. Together, these locations account for 43 per cent of all jobs across Sydney.

These locations will be an important focus for future growth because of their size, diversity of activities, their connections (mainly to the rail network), and the presence of major institutional activities such as health and education facilities or Sydney's major airports and port.(A Plan for Growing Sydney page 11)

Macquarie Park is identified as a strategic centre within the Global Economic Corridor within The Plan. (Figure 10)



ITEM 4 (continued)

A draft VPA was submitted to Council on the 28 January 2015 and is being reviewed by Council's General Counsel and Development Contribution Coordinator. The provisions of the VPA will be reported to Council at a later date.

It should be noted that at the time of the submission of the PP the State Government Strategic document *A Plan for Growing Sydney* had not yet been released. This document had previously been known as Draft Metropolitan Plan for Sydney to 2031. It is considered that the material submitted with the PP with respect to the strategic direction of Macquarie Park is still relevant as it addresses the Draft Metro Plan and the adopted Metro Plan that were the basis for the recently released *A Plan for Growing Sydney*.

Assessment of Need for the Planning Proposal Is this planning proposal the result of any strategic study or report?

Planning Proposal states:- (JBA - PP page 14)

"...the site has been subject of significant strategic planning work and is currently subject to a Planning Proposal that applies to the entire Macquarie Park Corridor"

Response

As stated previously Council has recently adopted and forwarded to DoPE draft Ryde LEP 20104 (Amendment 1) which provides deferred provisions for increased (incentive) FSR and building height controls to become available for development upon entering into an agreement with Council to implement roads and /or parks. The PP is in accordance with Amendment 1 which was developed through numerous studies over the past 10 years the latest being undertaken by Architectus in 2013.

Is the planning proposal the best means of achieving the objective, or is there a better way?

Planning Proposal states:- (JBA – PP page 8)

"The Planning Proposalwill enable the consent authority to approve the future Development Application ensuring that the redevelopment of the site is not delayed by the resolution of broader process issues with MPCPP."

Response

The PP seeks to increase the height and FSR for the site to the same maximums as proposed in draft LEP (Amendment 1).Council is anticipating that Amendment 1 will come into effect before June 2015 subject to no other significant delays occurring.

It should be noted that under the exhibited provisions of Amendment 1 the incentive FSR and height controls are made available to a specific site upon a PP being submitted for a site with a related Voluntary Planning Agreement.

Is the planning proposal consistent with the objectives and actions of the applicable regional or sub-regional strategy (including the Sydney Metropolitan Strategy and exhibited draft strategies)?



ITEM 4 (continued)

Voluntary Planning Agreement

The applicant advises that in conjunction with the Planning Proposal, Starin (a representative for the owner) is currently in the process of entering into a Voluntary Planning Agreement (VPA) for the delivery of the public benefit associated with the uplift in development potential from the increase in FSR and height.

The terms of the VPA are informed by the 'Draft Guideline for 'Un-deferrals' and delivery of Public Infrastructure' that was exhibited with the MPCPP.

The applicant in the Planning Proposal advises they are offering a monetary contribution in conjunction with a Section 94 contribution in response to obtaining increased height and floor space for the site. The applicant advises that the overall contribution provided to Council will take into account the value of the land to be dedicated to Council for the widening of Hyundai Drive and the value of any works in kind to construct the road. The area of land to be dedicated is approximately 275sqm.

The applicant on the 10 December 2014 was requested to submit a draft VPA based on a template prepared by Council's General Counsel. A draft VPA was submitted to Council on the 28 January 2015 and is currently with Council's General Counsel and Development Contribution Coordinator for consideration. A report to Council on the VPA will be provided to Council at a later date.

The works/requirements in the draft VPA that are under discussion include:-

- Dedication of the land to allow for the widening of Hyundai Drive to 16m. The land area dedicated is approximately 275m².
- Cash contribution in the vicinity of \$600,000.

The VPA negotiated outcomes will be in accordance with the infrastructure implementation framework prepared to support the development of the Corridor as proposed under Amendment 1.

It is considered that should Council support the PP the exhibition of the PP should not occur until the draft VPA is to Council's satisfaction so enabling the two documents to be exhibited together.

Support information

A number of reports and ancillary documentation have been provided in support of the Planning Proposal and are as follows:

- Indicative Design Scheme
- Parking and Traffic Study
- Site surveys

5. ASSESSMENT OF THE PLANNING PROPOSAL

Adequacy of Documentation

The documentation as submitted is satisfactory and addresses all necessary requirements.



ITEM 4 (continued)

The applicant advises the following: -

"The detailed design for the purposes of DA lodgement is still in the process of being developed. However, an indicative scheme which shows the general intent of the future development has been included at Appendix A for information. It is noted that since preparing the indicative scheme the proponent met with Council for a pre-DA meeting and Design Review Panel. The proponent is currently in the process of amending its design to reflect the Council's comments, which are not reflected in the indicative scheme presented with this planning proposal." (JBA PP page 10).

Justification/Need for a PP

The applicant has provided planning reasons for the justification or need for the planning proposal in Section 5 of the Planning Proposal.

In summary, the applicant provides the following key points for justification of the planning proposal:

"The Planning Proposal is the best way and currently the only way of achieving the intended outcome of increasing commercial space and associated services in the Macquarie Park corridor for the following reasons:

- The Planning Proposal provides incentive for the amalgamation and cohesive redevelopment of the site for a use which is better suited to the employment prospects of Macquarie Park than the existing buildings on the site.
- The Planning Proposal includes an improvement in the public domain, and a widening of Hyundai Drive so as to support two way traffic. Both of these public benefits reflect the objectives of the Macquarie Park corridor in the DCP, which include the provision of a new street network, and an improvement of the connectivity to the Macquarie Park station locations.
- The existing controls on the site, as well as the physical constraints of the existing site do not provide an appropriate incentive to redevelop the site, leaving it in its current state which is inconsistent with the vision of the Macquarie Park corridor.
- The Planning Proposal facilitates the evolution of Macquarie Park envisaged by Council from a Business Centre to an Urban Centre.
- The utilisation of Clause 4.6 to achieve the increased height and FSR envisaged for the site is considered inappropriate due to the scale of variation required."(JBA PP page 15).

- Levels 1 studio and 2 bedroom units and roof top garden
- Levels 2- 16 studio and 1 bedroom units
- Level 17 5 executive suits with open roof terrace
- Level 18 Roof level recreation area containing lap pool, café, gym and bar facilities on the site.(Figure 9- Indicative Design)

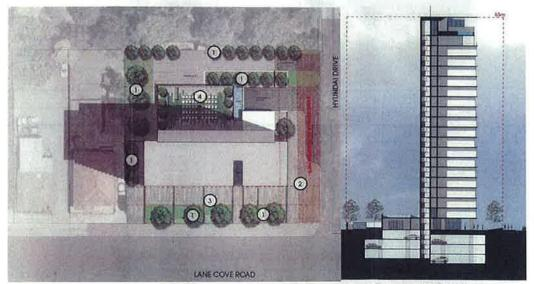


Figure 9 – Indicative Design(JBA PP – Indicative Design Pages 15&20)

Urban Design Review Panel

The concept plan for the site was reviewed by the Urban Design Review Panel (URDP) on the 12 November 2014. The URDP addressed areas relating to street widening setbacks, servicing and on grade car parking, massing strategy, architectural diversity and building identity, common open space and café use.

The URDP in their review stated the following:-

The panel considers that the proposal (with amendments suggested) provides the opportunity for a simple and elegant building form that will enhance the Macquarie Park area and Lane Cove Road. With further design development of the Hyundai Drive elevation (so that its character is of a street front elevation rather than a side elevation) and the rear elevation to provide activity and visual interest beyond the faceted façade, the proposal can provide a high quality solution.

The panel supports the provision of facilities on the top floor of the development. This will create an area of significant amenity for the visitors and excellent views. The panel also supports the ground floor café although question its location.

The panel supports the overall direction and architectural treatment of the proposal. However there are still some areas that need further design and adjustment.the panel recommends that amended drawings are provided to another panel meeting for discussion.



ITEM 4 (continued)

Proposed Height of Buildings Map	
	Height of Buildings Map Sheet HOB_005
	Maximum Building Height (m)
I m fix a	1 月 45
	57
MARCUARIE PARK	65
	75
Y / / /	92
	99

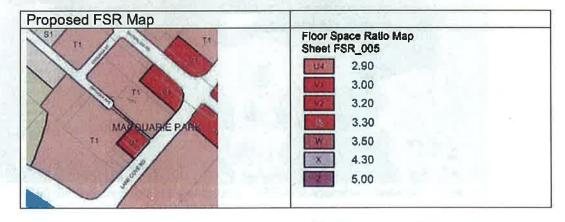


Figure 8 – Proposed FSR and Height

Objectives and Intended Outcomes

The applicant identifies the primary objective of the Planning Proposal as follows:

"The amendments will allow for a serviced apartments development to be delivered on the site that is consistent with Council's envisaged built form and strategic planning objectives for the Macquarie Park Corridor.(JBA PP Pge 1)

"...develop a complimentary business use to support the key commercial functions of Macquarie Park as well as providing significant public domain improvements, including land dedication, which will enable the provision of part of the fine grain road network and improved pedestrian connectivity that will support use of the public transport infrastructure within the Corridor" (JBA PP Pge 14)

The Planning Proposal is accompanied by an indicative Concept Plan prepared by Group GSA that indicates the following:-

- 3 basement car parking levels
- 18 storey building (over 3 basement car parking levels 65m in height
- 5.8m widening to Hyundai Drive
- Ground floor reception, service areas and café



ITEM 4 (continued)

Other key documents which provide strategic context include:-

- Inner North Subregion and Draft Subregional Strategy
- City of Ryde Local Planning Study; and
- Macquarie Park Corridor General Background Studies including:-
 - Macquarie Park Plan Review Architectus 14 May 2013'
 - Space Syntax Movement Study 2010;
 - Macquarie Park Parking Study (2009), ARUP;
 - o Bitzios Macquarie Park Transport Management Plan;
 - Stephen Collier Road Network Structure Plan;
 - Hill PDA Opinion on the Value of Incentive Floor Space, 17 September 2007;
 - City of Ryde Infrastructure Cost Study 2010; and
 - Drew Bewscher and Associates Macquarie Park Flood Management Plan.

4. PROPOSED AMENDMENTS TO RYDE LEP 2014

Proposal

The Planning Proposal seeks to change the height and floor space controls applying to the site to facilitate the development of the site for a serviced apartment development that contains:-

- 148 serviced apartments/120 car spaces
- Ground floor café and lobby
- Roof level recreation area containing lap pool, café, gym and bar facilities on the site.

The use of the site for a serviced apartment is currently permitted with Council consent in the B3 Commercial Core Zone.

The applicant states:-

"..... this Planning Proposal seeks to increase the height and FSR for the site as proposed under MPCPP (Macquarie Park Corridor Planning Proposal). The Planning Proposal therefore reflects Council's desired built form outcome and will enable the consent authority to approve the future Development Application ensuring that the redevelopment of the site is not delayed by the resolution of broader process issues with MPCPP. (JBA PP Page 8).

"Consistent with the amendments envisaged under the MPCPP and to facilitate the development, the following amendments to Ryde LEP 2014 are proposed:-

- increase the 'maximum height of buildings' development standard from 37m to 65m; and
- increase the maximum FSR development standard from 2:1 up to 3:1 (JBA PP Page 9) (see figure 8)



ITEM 4 (continued)

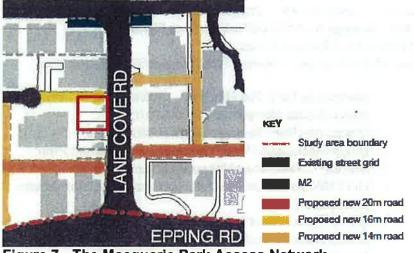


Figure 7 - The Macquarie Park Access Network

3. STRATEGIC CONTEXT

The strategic planning framework for this Planning Proposal is found in the recently released NSW State Government key document:-

Plan for Growing Sydney - December 2014

The Plan which guides land use and planning decisions for the next 20 years identifies the Government's vision for Sydney as a strong global city, a great place to live.

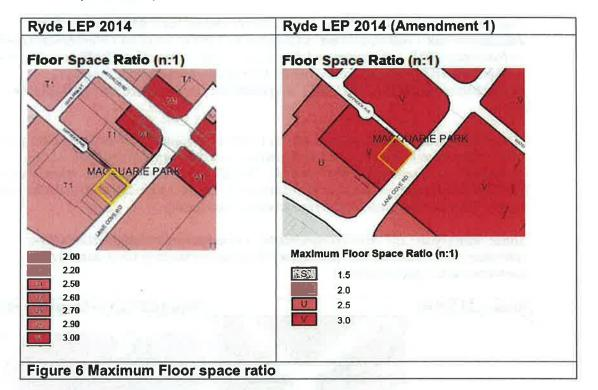
To achieve this vision, the Government has set down goals that Sydney will be:

- 1. a competitive economy with world-class services and transport;
- 2. a city of housing choice with homes that meet our needs and lifestyles;
- 3. great place to live with communities that are strong, healthy and well connected; and
- 4. a sustainable and resilient city that protects the natural environment and has a balanced approach to the use of land and resources.

In the Plan Macquarie Park Corridor is identified as a strategic centre the priorities of which include:-

- 1. to retain a commercial core in Macquarie Park for long-term employment growth.
- 2. to concentrate capacity for additional mixed-use development around train stations, including retail, services and housing.
- 3. Support education and health-related land uses and infrastructure around Macquarie University and Macquarie University Private Hospital.
- 4. Support the land use requirements of the Medical Technology knowledge hub.
- 5. Investigate opportunities to deliver a finer-grain road network in Macquarie Park.





Draft DCP 2014 - Part 4.5 Macquarie Park Corridor

Council resolved on 22 October 2013 to amend Ryde Development Control Plan (DCP) to provide detailed guidance to the incentive scheme and to co-ordinate the implementation of the proposed new parks and roads which are based on the Open Space and Access Network Maps.

Council on the 9 December 2014 resolved to endorse the draft Plan for exhibition. It is anticipated that the Draft DCP Part 4.5 Macquarie Park will be on exhibition in March 2015.

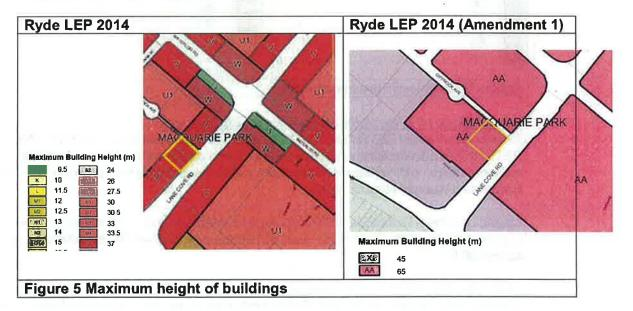
Under the draft DCP and the adopted Access Network Plan the subject property is identified as adjacent to Hyundai Drive where the widening of Hyundai Drive to 16m is indicated. (see Figure 7).



The Plan, known as Draft Ryde Local Environmental Plan 2014 (Amendment 1) Macquarie Park - was submitted to Department of Planning and Environment (DoPE) in November 2013 with a request that the plan come into effect. DoPE subsequently advised that RLEP Amendment 1 would not be processed until Council's comprehensive LEP i.e. LEP 2014 was gazetted. This occurred on 12 September 2014.

Council has been in discussions with the DoPE in the past 12 months regarding the most effective way to administratively deliver the outcomes of the Plan i.e. the incentive floor space and height controls. On 23 December 2014 requested that the DoPE provide direction as how to proceed with respect to those administrative issues so the Plan can be come into effect as soon as possible.

Under draft Ryde LEP 2014 (Amendment 1) the maximum height of a building permitted on the site is 65m (see figure 5) and the maximum floor space ratio permitted is 3:1.(see figure 6)





ITEM 4 (continued)

The proposed use of the site as a serviced apartment is permitted with Council consent in the B3 Commercial Core zone. Other key uses permitted in the B3 zone include light industries and commercial premises (which are comprised of a variety of retail, office and business land uses) and hotel and motel accommodation.

Draft Ryde LEP 2014 (Amendment 2) - Subdivision of Serviced apartments Under LEP 2010 the strata subdivision of serviced apartments was prohibited in the B3 zone. As a result of concerns by the DoPE over the prohibition on subdivision of such development Council was required to delete the clause relating to the prohibition from LEP 2014. As a result a serviced apartment development can currently be subdivided.

Council on the 8 October 2013 resolved to amend Ryde LEP 2014 (known as draft Ryde LEP (Amendment 2)) with one of the amendments being the re-introduction of the prohibition on the subdivision of serviced apartments in the B3 zone. Council on the 11 November 2014 was advised of the outcomes of the exhibition of draft LEP (Amendment 2) and resolved to adopt the Plan and that it be forwarded to the DoPE to come into effect.

Draft Ryde LEP 2014 (Amendment 2) was forwarded to the Parliamentary Counsel and the Department on the 29 November 2014 for drafting prior to notification on the NSW legislation website.

The applicant by e-mail dated the 10 December 2014 confirms that they understand strata subdivision of serviced apartments in the B3 zone is not supported by Council.

Building Height and FSR

Ryde LEP 2014

Under Ryde LEP 2014 the maximum height of a building permitted on the site is 37m (see figure 5) and the maximum floor space ratio permitted is 2:1(see figure 6)

Draft Ryde LEP 2014 (Amendment No. 1)

On 22 October 2013 Council resolved to adopt Open Space and Access Network Maps that identify the extent and location of proposed roads and parks in the Macquarie Park Corridor (MPC) and draft planning controls for the MPC that provide incentives (additional height and floor space) in return for the proposed parks and new roads.

Specifically the adopted changes for the MPC include:-

- Provisions for increased (incentive) FSR and building height controls to become available for development upon entering into an agreement with council to implement roads and / or parks as an in-kind or cash contribution.
- New maps including maximum incentive FSRs and maximum incentive building heights.



ITEM 4 (continued)



Fig 3 Locational context (JBA PP Page2)

Macquarie Park is the location of many of Australia's leading companies including Optus and Foxtel, and plays a strategic role in this economy. It is a specialised centre offering a range of commercial research activities in the areas of information technology, telecommunications, pharmaceuticals, medicine, health and education.

The corridor has developed into a major employment centre in the past 30 years.

2. CURRENT PLANNING CONTROLS

Zoning and Land Use

The subject site is zoned B3 Commercial Core under the Ryde LEP 2014. An extract of the zoning map is shown in Figure 4.



Figure 4 - LEP 2014 Land Zoning Map



ITEM 4 (continued)

Topography

The site is essentially level, falling from the Lane Cove Road frontage to the rear of the site. Lane Cove Rd rises up to the site from the north making the site have a dominate location when viewed from the north. (JBA PP Page 3).

Context

Immediate Context

The subject site is located on Lane Cove Road between its major intersections with Waterloo and Epping Roads. It has a secondary frontage to Hyundai Drive, a narrow one-way road that connects to Giffnock Avenue.

The immediate context is a mix of low to medium rise commercial, light industrial and warehouse development (see Figure 2). Relatively recent commercial developments such as the Aristocrat building to the south and the Hyundai building to the north are generally 7 to 8 storeys in height. Older development, such as the one to the north of the site are typically lower in height. (JBA PP Page 2).



Figure 2 Aerial photo(JBA - PP page 4).

Broader Context

The Macquarie Park Corridor is a 75km² employment centre located equidistant from Sydney City and Parramatta City Centre. Employment within the Corridor exceeds 39,000 and more than 30,000 students attend Macquarie University.

The Corridor is bounded by arterial roads - the M2, Epping Road, and Delhi Road. On the southern side of Epping Road the Corridor is adjoined by low density residential development. (see Figure 3 – Locational context)

The Macquarie Park Corridor is part of Sydney's Global Economic Corridor and a specialised commercial precinct, with more than 800,000sqm of commercially zoned land, being a mix of B3 Commercial Core, B4 Mixed Use and B7 Business Park. (JBA – PP Page 2).



ITEM 4 (continued)

1. SITE DESCRIPTION AND CONTEXT

Site Description

The land the subject of the Planning Proposal is known as 388 – 392 Lane Cove Road, Macquarie Park being LOTS 44 – 46 in DP 1111722. The site has:-

- Three separate land holdings with a total site area of 2 477sqm
- a frontage of 52m to Lane Cove Road,
- a frontage to 47m to Hyundai Drive

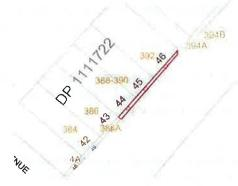
The site is located on the south west corner of Lane Cove Road and Hyundai Drive (Figure 1 Site)

Figure 1 Site (JBA – PP page 3)

The site contains two single storey dwelling houses separated by a hard paved area currently used as a plant hire office, storage of heavy earthworks equipment and a dwelling house(PP JBP AppC Page 11).

All three sites are under the one ownership.

LOTS 51 – 53 DP1111722 along the frontage of Lane Cove Road (see Figure1A) have been acquired by the RMS for the purposes of future road widening and do not form part of the planning proposal site . (JBA PP page 3).







ITEM 4 (continued)

Discussion

The following outlines the "gateway plan-making process", a summary of required content of a planning proposal and the assessment of the subject planning proposal.

Gateway Plan-Making Process

- 1. **Planning proposal** this is an explanation of the effect of and justification for the proposed plan to change the planning provisions of a site or area which is prepared by a proponent or the relevant planning authority such as Council. The relevant planning authority decides whether or not to proceed at this stage.
- 2. Gateway determination by the Minister for Planning or delegate if the planning proposal should proceed, and under what conditions it will proceed. This step is made prior to, and informs the community consultation process.
- 3. Community Consultation the proposal is publicly exhibited (generally low impact proposals for 14 days, others for 28 days).
- 4. Assessment the relevant planning authority considers public submissions. The relevant planning authority may decide to vary the proposal or not to proceed. Where proposals are to proceed, it is Parliamentary Counsel which prepares a draft local environmental plan – the legal instrument.
- 5. **Decision** the making of the plan by the Minister (or delegate).

According to section 55 of the Environmental Planning and Assessment Act 1979, a Planning Proposal must include:

- A statement of objectives and intended outcomes of the proposal
- An **explanation** of the provisions of the proposal;
- A justification of the objectives, outcomes and provisions including the process for implementation;
- Maps where relevant, containing the appropriate detail are to be submitted, including land use zones; and
- Details of the community consultation that will be undertaken.

Council is the relevant planning authority for this proposal.

The report relates to step 1 of the Plan making process. The key areas addressed in this report in the assessment of the subject Planning Proposal are:

- 1. Site Description and Context
- 2. Current Planning Controls
- 3. Strategic Context
- 4. Proposed amendment to LEP 2014
- 5. Appraisal of the Planning Proposal



ITEM 4 (continued)

- (b) That Council endorse forwarding the planning proposal for 388 392 Lane Cove Road, Macquarie Park to receive a gateway determination in accordance with Section 56 of the Environmental Planning and Assessment Act 1979 and that the Ministers delegation enabling Council to determine the LEP be requested.
- (c) That Council endorse that in the event of a gateway determination being issued pursuant to Section 56 of the Environmental Planning and Assessment Act 1979, the Planning Proposal not be placed on public exhibition until a draft Voluntary Planning Agreement which is satisfactory to Council has been submitted to Council and the two documents are exhibited at the same time.
- (d) That Council endorse that a further report be presented to Council following the completion of the exhibition period advising of the outcomes and next steps.

ATTACHMENTS

1 338 to 392 Lane Cove Road, Macquarie Park - Planning Proposal -CIRCULATED UNDER SEPARATE COVER

Report Prepared By:

Susan Wotton Strategic Planner

Report Approved By:

Meryl Bishop Manager - Urban Planning

Dominic Johnson Group Manager - Environment and Planning



ITEM 4 (continued)

The Planning Proposal (JBA PP) is **ATTACHMENT 1 - CIRCULATED UNDER SEPARATE COVER**.

Council on the 22 October 2013 resolved to adopt Ryde LEP 2014 (Amendment 1) – Macquarie Park and forward the Plan to the Department of Planning and Environment (DoPE) with a request that the Minister make the Plan. On that date Council also adopted the Macquarie Park Access Network Strategy and Open Space Network Strategy Plans (MPSP).

Under Amendment 1 the site has a maximum FSR of 3:1 and a maximum height of 65m. The additional FSR and height is subject to the provision of a Voluntary Planning Agreement being entered into with Council which includes the dedication of a strip of land to increase the width of the adjacent Hyundai Drive from 10m to 16m as indicated on the MPSP.

The proposed increases in the PP to FSR and height on the site are in accordance with those permitted under Amendment 1. Details of the general terms of a draft VPA have been provided to Council in the PP which indicate the provision of the required road widening. A formal draft VPA was lodged with Council on the 28 January 2015 and is under consideration. The provisions of the VPA will be reported to Council at a later date.

The master plan for the site was reviewed by the Urban Design Review Panel (URDP) on the 12 November 2014. UDRP advised that the panel supports the overall direction and architectural treatment of the proposal.

As the development proposed for the site complies with the zoning of the land under Ryde LEP 2014 and the floor space and height controls in the planning proposal comply with those in Draft Ryde LEP 2014 (Amendment 1) it is recommended that the proposal be supported.

It is considered that should a Gateway Determination be issued by the Minister that the exhibition of the Planning Proposal should not occur until the draft VPA is to Council's satisfaction. This will ensure that the VPA and the Planning Proposal are exhibited together for consideration by the community.

RECOMMENDATION:

- (a) That Council support the Planning Proposal for 388 392 Lane Cove Road, Macquarie Park (LOTS 44 – 46 in DP1111722) to amend Ryde Local Environmental Plan 2014 by:-
 - amending the Height of Buildings Map for the site to a maximum height of 65m
 - amending the Floor Space Ratio Map for the site to a maximum FSR of 3:1



4 PLANNING PROPOSAL - 388 - 392 LANE COVE ROAD MACQUARIE PARK

Report prepared by: Strategic Planner File No.: GRP/09/5/1/7 - BP15/13

REPORT SUMMARY

Council has received a Planning Proposal (PP) to amend controls within LEP 2014 as they apply to 388 – 392 Lane Cove Road, Macquarie Park being LOTS 44 – 46 in DP1111722 (known as the "the site").

The Planning Proposal seeks to review the height and floor space controls applying to the site to facilitate the development of the site for a serviced apartment development containing 148 serviced apartments and approximately 120 car parking spaces.

This will require:

- Amending LEP 2014 Height of Buildings Map to increase the maximum height of buildings permitted at the site to 65m and
- Amending LEP 2014 Floor Space Ratio Map to increase the FSR across the whole of the site to 3:1.

The site is currently zoned B3 Commercial Core (B3) and serviced apartments are a permitted use in the B3 zone with Council consent.

A Proposed Concept Masterplan for the site was submitted with the PP. The below table indicates the proposed development within that Masterplan.

SUMMARY OF PROPOSED AND EXISTING DEVELOPMENT

1.43.54	388 – 392 Lane	e Cove Road, Macquarie Park
Existing Land Use	Two single storey brid separated by a hards Currently used as a p office and storage of earthworks equipmen dwelling house(PP Ap	tand area lant hire heavy it and a
Proposed Land Use	 148 serviced apart Ground floor café a 1st floor roof garde 	en on area containing lap
Proposed E	Building Heights	Increase in building height from 37m to 65m (18 storeys over 3 basement parking levels)
Proposed Floor Space Ratio Increase in FSR from 2:1 to 3:1		Increase in FSR from 2:1 to 3:1

Council Attachments Page 2

ATTACHMENT 1

٦

 \bigcirc

 \bigcirc

ę.

R

Reproduction of this document or any part thereof is not permitted without prior written permission of JBA Urban Planning Consultante Pty Ltd.

JBA operates under a Quality Management System that has been certified as complying with ISO 9001:2008. This report has been prepared and reviewed in accordance with that system. If the report is not signed below, it is a preliminary draft.

This report has been prepared by:

Michael Rowe

2/12/2014

This report has been reviewed by:

A.

Jennie Buchanan

2/12/2014

 \bigcirc

 $(\hat{})$

0

ATTACHMENT 1

388 - 392 Lane Cove Road, Macquarie Park • Planning Proposal 12 December 2014

Contents

1.0	Introduction			
2.0	Site	Description	2	
	2.1 2.2 2.3	Site Location and Context Site Description Surrounding Development	2 3 5	
3.0	Background		7	
	3.1 3.2	Macquarie Park Corridor Planning Proposel STARIN Mecquarie Park	7 8	
4.0	The Proposal			
	4.1 3,2 4.3	Proposed Amendments to Ryde LEP 2014 Indicative Development Proposal Voluntary Planning Agreement	9 10 12	
5:0	Nee	d for the Planning Proposal	14	
	5.1 5.2 5.3	Is the planning proposal a result of any strategic study or report? Is the planning proposal the best means of achieving the objectives or intended outcomes, or is there a better way? Is there a net community benefit?	14 15 16	
6.0	Rela	tionship to Strategic and Statutory Framework	17	
	6.1 6.2 6.3 6.4 6.5	State and Regional Strategic Framework State Legislation Local Strategic Framework State and Regional Statutory Framework Local Statutory Framework	17 19 20 21 22	
7.0	Environmental Analysis			
	7.1 7.2 7.3 7.4	Built Form Overshadowing Traffic Generation Public Benefits of Proposal	24 24 24 25	
8.0	State and Commonwealth Interests			
9.0	Community Consultation			
10.0	0 Conclusion			

\bigcirc

JBA = 13637



2

3

4

4

5

5

6

9

10

11

11

12 12

18

25

 \bigcirc

ITEM 4 (continued)

ATTACHMENT 1

388 - 392 Lane Cove Road, Macquarie Park - Planning Proposal 12 December 2014

Contents

Figures 1 Location Plan 2 Planning Proposal Site 3 Site Plan # The site, as viewed from the western side of Lane Cove Road 5 The site, as viewed from the eastern side of Lane Cove Road 9 Development to the south of the site 7 Adjacent development to the north of the site 8 Elevations showing the amended LEP Envelope 9 Perspectives of the amended LEP envelope 10 Indicative elevations 11 Photomontage view from Lane Cove Road 12 Indicative ground floor plan 13 Indicative typical floor plan 14 Existing treatment of the site (left) to Hyundai Drive Tables 1 Summary of the AM peak trip generation Appendices A Architectural Report В Site Survey 2 Tale Surveyory

II JEA - 13637

C Transport Report

and the open so seen

 $\left(\right)$

ATTACHMENT 1

388 - 392 Lane Cove Road, Macquarie Park - Planning Proposal | 2 December 2014

1.0 Introduction

This Planning Proposal is submitted to the City of Ryde Council (Council) on behalf of STARIN. The Planning Proposal is written in support of an amendment to the height and Floor Space Ratio (FSR) development standards as they apply to 388 – 392 Lene Cove Road, Macquarie Park (the site).

The site is the subject of a Council led Planning Proposal known as the 'Macquarie Park Corridor Planning Proposal' (MPCPP). The effect of the MPCPP is to increase the floor space ratio and height controls applying to the Macquarie Park Corridor to encourage development that implements new roads and parks. However, because of delays associated with resolving the appropriate process / mechanisms to deliver the benefits associated with the MPCPP, Council recommended that the Proponent lodge a site specific Planning Proposal that reflects the increased height and FSR proposed under the MPCPP, so that the future redevelopment of site is not delayed by the resolution of broader process issues with the MPCPP.

Consequently the Planning Proposal seeks to emend the following development standards applying to the site:

- increase the maximum height of buildings from 37 m up to 65m; and
- increase the maximum FSR from 2:1 up to 3:1.

The above amendments will allow for a serviced apartments development to be delivered on the site that is consistent with Council's envisaged built form and strategic planning objectives for the Macquaria Park Corridor.

This Planning Proposal describes the site, the proposed amendments to the LEP and provides an environmental assessment. The report should be read in conjunction with the urban design study/indicative concept plans (Appendix A) and specialist consultant reports appended to this proposal (refer Table of Contents). The report is written in accordance with the Department of Planning and Infrastructure's published *Guide to Preparing a Planning Proposal*.

JBA # 13637 1

ATTACHMENT 1

388 - 392 Lane Cove Road, Mecquerie Park • Planning Proposal 12 December 2014

2.0 Site Description

2.1 Site Location and Context

The site is located at 388 - 392 Lane Cove Road, Macquarie Park within the City of Ryde Local Government Area.

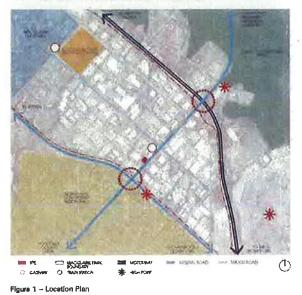
The Macquarie Park Corridor is a 75km² employment centre located equidistant from Sydney City and Parramatta City Centre. Employment within the Corridor exceeds 39,000 and more than 30,000 students attend Macquarie University. The Corridor is bounded by arterial roads – the M2, Epping Road, and Delhi Road. On the southem side of Epping Road the Corridor is adjoined by low density residential development.

The Macquarie Park Corridor is pert of Sydney's Global Economic Corridor and a specialised commercial precinct, with more than 800,000m² of commercially zoned land, being a mix of B3 Commercial Core, B4 Mixed Use and B7 Business Park.

The subject site is located on Lane Cove Road between its major intersections with Waterloo and Epping Roads. It has a secondary frontage to Hyundal Drive, a narrow one-way road that connects to Giffnock Avenue.

The immediate context is a mix of low to medium rise commercial, light industrial and warehouse development. Relatively recent commercial developments such as the Aristocrat building to the south and the Hyundal building to the north are generally 7 to 8 storeys in height. Older development, such as the one to the north of the site are typically lower in height.

The site's locational context is shown at Figure 1.



2 JBA . 13837

Council Attachments Page 7

ITEM 4 (continued)

ATTACHMENT 1

388 - 392 Lane Cove Road, Mecquarie Park - Planning Proposal 12 December 2014

O

Source: Group GSA

2.2 Site Description

The site is legally described as Lots 44-46 in DP 1111722 as shown in Figure 2. A Survey Drawing is included at Appendix B. The land is owned by Shri Ganesh Capital Pty Ltd ATF Macquarie Business Centre Unit Trust. The total area of the site is 2,477 nr². The site is roughly square in shape, with a 52 m frontage to Lane Cove Road and a 47 m frontage to Hyundai Drive.

It is noted that there are also Lots 51-53 in DP 1111722 along the frontage of Lane Cove Road (see Figure 2). These lots have been acquired by the RMS for the purposes of future road widening and do not form part of the planning proposal site.




Figure 2 - Planning Proposal Site Source: Six Meps

()

0

The site is essentially level, falling slightly from the Lane Cove Road frontage to the rear of the site. Approaching the site from the north, Lane Cove Road rises up to the site, making it a prominent location when viewed from the north.

Existing structures on the site include two single storey brick cottages, separated by a hardstand area (see Figures 3 - 5). A number of trees are planted, mostly along the edges of the site.

3 JBA # 13637



ITEM 4 (continued)

ATTACHMENT 1

 \bigcirc

 \bigcirc

388 - 392 Lane Cove Road, Macquarie Park - Planning Proposal 12 December 2014



Figure 3 - Site Plan Source: Group GSA



Figure 4 - The site, as viewed from the western side of Lane Cove Road

4 JBA • 13637

ATTACHMENT 1

ITEM 4 (continued)

0

0

0

388 - 392 Lane Cove Road, Macquarie Park • Planning Proposal 12 December 2014




Figure 5 - The site, as viewed from the eastern side of Lane Cove Road

2.3 Surrounding Development

The site interfaces with a variety of building typologies. Buildings immediately to the south are one storey and domestic in scale before rising up (see Figure 6). To the rear is a commercial two storey, large footprint development. North of the site is the 8 storey Hyundai building, a commercial development with a car showroom at the ground level (see Figure 7). The building features a plaza along Hyundai Drive opposite the site.



Figure 6 - Development to the south of the site

JBA 13637 5



ITEM 4 (continued)

ATTACHMENT 1

0

 \bigcirc

388 - 392 Lane Cove Road, Macquarie Park = Planning Proposal 12 December 2014



Figure 7 - Adjacent development to the north of the site

6 JBA # 13637

ATTACHMENT 1

388 - 392 Lans Cove Road, Macquarie Park - Planning Proposal 12 December 2014

3.0 Background

3.1 Macquarie Park Corridor Planning Proposal

To support growth and development in Macquarie Park, Council identified that the area requires substantial new infrastructure (including new roads and open space) to meet the needs of existing and future residents and workers.

Council has had a planning incentives scheme in place in Macquarie Park Conidor since 2006. In 2008 refinements to strengthen the incentive planning controls were included in a Draft Local Environmental Plan arrendment, known as DLEP Amendment 1. However due to the legal complexities of the proposed incentive controls, it took nearly two years of negotiation with the Department of Planning and Environment (the Department). The delay in approving DLEP Amendment 1 for axhibition meant that the financial incentive model prepared by Council in 2007/8 was out-dated and required review.

To address this, Council allocated funds in the 2011/12 budget to review the Macquarie Park Development Control Plan (MPDCP) and DLEP Amendment 1. A multidisciplinary consultant team - comprising traffic planners, urban designers, land economists and planners - was engaged to prepare a feasibility assessment in relation to the planning Incentives (additional height and floor space) and to make recommendations to ensure that council could leverage proposed new open space and roads through the development process.

The recommendations of the review were then incorporated into the MPCPP. The purpose of the MPCPP is to add height and FSR development standards for the Macquaria Park Corridor to enable the implementation of new roads and parks that will support employment growth and the evolution of the Macquarie Park Corridor from business park to specialised employment centre with a continued focus on research and technology.

The amendments in the MPCPP were prepared to create a planning "incentive" as a mechanism to implement new local roads and parks. Specifically additional floor space and height are deferred until such time as an agreement to deliver and/or contribute to new roads and parks is executed. Upon an agreement being reached between the developer and Council the additional floor space and height will be un-deferred and made available for development through a streamlined Gateway process.

The Macquarie Park Plan Review – Recommendations Paper prepared by Architectus, which was ultimately adopted in the MPCPP, recommended that the development standards that applied to the subject site be amended as follows:

increase the maximum height limit from 37m up to 65m; and

increase the maximum FSR from 2:1 up to 3:1.

The Recommendations Paper, which was informed by the traffic study prepared by Bitzios Traffic Consultants in consultation with the RMS, also recommended that a new 16m access road be provided within part of the site along the northem boundary. The road would effectively expand the width of Hyundai Drive to provide a two way road between Giffnock Avenue and Lane Cove Road.

On 9 April 2013 Council resolved to place the MPCPP on public exhibition in accordance with a Gateway Determination issued by the Department under section 57 of the EP&A Act. Following a review of the submissions made during

JBA = 13637 7

Attachment 1 - 388 to 392 Lane Cove Road, Macquarie Park - Planning Proposal

ITEM 4 (continued)

ATTACHMENT 1

63

388 - 392 Lane Cove Road, Macquarle Park - Planning Proposal 12 December 2014

public exhibition, on 15 November 2013 Council sent the MPCPP to the Department for its final assessment.

It is understood that, whilst the Department is supportive of the MPCPP in principle, and has no issue with the height and FSR increase proposed, it does have some issues with the un-deferral process that relies separate planning proposels to be lodged for each site that wishes to utilise the Incentives. Accordingly, the making of the MPCPP has been delayed significantly.

3.2 STARIN Macquarie Park

In the last quarter of 2013 the proponent began the process of purchasing 388 – 392 Lane Cove Road, Macquarie Park with the view of developing the site for serviced apartments under its new brand STARIN. The proponent met with Council in December 2013 for preliminary discussions about the site. At the time Council encouraged the proponent to wait until the middle of 2014 when it anticipated the MPCPP would have been made.

In the intervening period STARIN elected to run an architectural design competition in order to ensure that their proposal delivered the highest level of design excellence. The brief for the competition was predicated on the increased development potential under the MPCPP. Three architectural firms Group GSA, Sissons and Robert Nichol and Sons, participated in the competition, with Group GSA being declared the winners.

The architectural competition was aimed at achieving design excellence and supporting Council's vision of:

"guidling! evolution of the erea from Business Park to urban centre, making it more attractive to workers and Ryde residents through the provision of an effective access network and parks, plazes and other recreation opportunities whilst also encouraging employment diversity",

Following completion of the competition STARIN commenced the process of preparing the design for lodgement of a Development Application. It met with the Council to discuss the status of the MPCPP in August 2014. At that meeting Council advised that because of the delays with the MPCPP, and the need for a separate planning proposal under the MPCPP to be lodged regardless, STARIN should consider lodging a site specific Planning Proposal that reflects the increased height and FSR proposed under MPCPP.

The proponent also met with the Department of Planning and Environment (the Department) in order to discuss the development and the process being followed. Council and the Department have agreed that the widening of Hyundai Drive in order to provide a two way connection from Lane Cove Road to Giffnock Avenue was a critical issue. A meeting was subsequently also held with RMS and Council, who in principal agreed to the proposed changes to Hyundai Drive.

Accordingly, this Planning Proposal seeks to increase the height and FSR for the site as proposed under MPCPP. The Planning Proposal therefore reflects Council's desired built form outcome and will enable the consent authority to approve the future Development Application ensuring that the redevelopment of the site is not delayed by the resolution of broader process issues with MPCPP.

8 JBA . 13637

0

()

0

ATTACHMENT 1

388 - 392 Lane Cove Road, Macquarie Park • Planning Proposal 12 December 2014

4.0 The Proposal

This section of the report describes the proposed future development on the site which is to be facilitated by this Planning Proposal.

An Architectural Report containing a site analysis, the proposed LEP envelope amendments and an indicative scheme has been prepared by Group GSA to inform the Planning Proposal and provided at Appendix A.

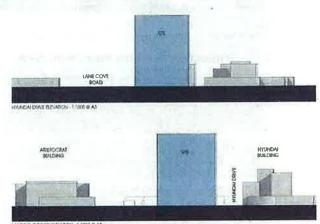
4.1 Proposed Amendments to Ryde LEP 2014

Consistent with the amendments envisaged under the MPCPP and to facilitate the development detailed below, the following amendments to Ryde LEP 2014 are proposed:

 increase the 'maximum height of buildings' development standard from 37m to 65m; and

increase the maximum FSR development standard from 2:1 up to 3:1.

Elevations of the extruded LEP envelope and perspective views are shown at Figures 8 and 9 respectively.



LANECCAS BOAD ELEVANON - 1 1000 @ A

Figure 8 - Elevations showing the amended LEP Envelope Source: Group GS4





ITEM 4 (continued)

ATTACHMENT 1

()

388 - 392 Lane Cove Road, Macquarie Park • Planning Proposal 12 December 2014

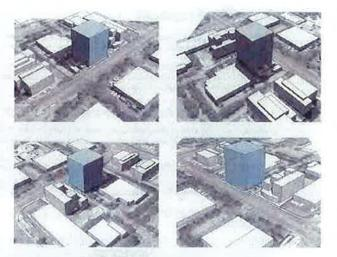


Figure 9 - Perspectives of the amended LEP envelope Source: Group GSA

4.2 Indicative Development Proposal

As detailed in Section 3.2, the site has been the subject of an architectural design competition. The brief for the design competition was prepared using the amended height and FSR controls proposed in the MPCPP and detailed controls in the Macquarie Park section of Ryde Development Control Plan 2008 (DCP). The indicative development proposal therefore reflects a scheme that is compliant with the MPCPP and generally in accordance with the DCP controls.

The detailed design for the purposes of DA lodgement is still in the process of being developed. However, an indicative scheme which shows the general intent of the future development has been included at Appendix A for information. It is noted that since preparing the indicative scheme the proponent met with Council for a pre-DA meeting and Design Review Panel. The proponent is currently in the process of amending its design to reflect the Council's comments, which are not reflected in the indicative scheme presented with this planning proposal.

Elevations illustrating how the building relates to the LEP envelope are provided at Figure 10. A photomontage of the winning design competition scheme (Note: this design has since been refined) is provided at Figure 11. An indicative ground floor plan and typical floor plan are also provided at Figures 12 and 13.

10 JBA . 13637



ITEM 4 (continued)

ATTACHMENT 1



Figure 11 - Photomontage view from Lane Cove Road Source: Group GSA

٢

JBA . 13637 11



ATTACHMENT 1

388 - 392 Lane Cove Road, Macquaris Park - Planning Proposal 12 December 2014



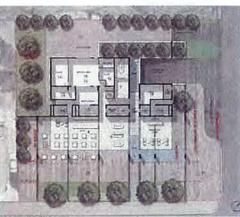
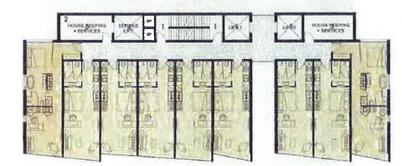


Figure 12 - Indicative ground floor plan Source: Group GSA



LEVEL 2-17 FLOOR PLAN (SCALE 1: 200@A3)

48 SQM 1 BED SUITE 40 SQM STUDIO

> Figure 13 - Indicative typical floor plan Source: Group GSA

4.3 Voluntary Planning Agreement

In conjunction with the Planning Proposal, Starln is currently in the process of entering into a Voluntary Planning Agreement (VPA) for the delivery of the public benefit associated with the uplift in development potential from the increase in FSR and height.

The terms of the VPA are informed by the 'Draft Guideline for 'Un-deferrals' and delivery of Public Infrastructure' that was exhibited with the MPCPP.

12 JBA + 13637

ATTACHMENT 1

388-392 Lane Cove Road, Macquaria Park - Planning Proposal 12 December 2014

C

The general terms of the Draft VPA are as follows:

The contribution will be the sum of the value of the:

- FSR Uplift (1:1): 2,477 m² x \$250* = \$819,250; and
- Section 94 contribution.

Less the value of:

- the area of land to be dedicated (\$250 per square metre); and
- · any works in kind to construct the road

• The rate nominated in the Dreft Guideline

JBA 1 13637 13

Council Attachments Page 18

ATTACHMENT 1

388-392 Lane Cova Road, Macquaria Park - Planning Proposal 12 December 2014

5.0 Need for the Planning Proposal

The controls in Ryde LEP 2014 do not reflect Council's envisaged built form on the site and do not provide an appropriate Incentive to widen Hyundai. As detailed in Section 3.1, the site has been subject of significant strategic planning work and is currently subject to a Planning Proposal that applies to the entire Macquarie Park Corridor that for other reasons has become stalled.

Additionally, Section 6.0 demonstrates that the Macquarie Park corridor has been allocated significant strategic growth in regards to the jobs capacity. As the existing planning controls within Macquarie Park do not reflect a capacity which would provide enough incentive to grow the corridor by an estimated 21,000 additional jobs by 2031, it is considered that the planning controls will need to be altered in order to meet this strategic goal.

The site presents an excellent opportunity to develop a complimentary business use to support the key commercial functions of Macquarle Park as well as providing significant public domain improvements, including land dedication, which will enable the provision of part of the fine grain road network and improved pedestrian connectivity that will support use of the public transport infrastructure within the Comidor.

5.1 Is the planning proposal a result of any strategic study or report?

The planning of the Macquarie Park Corridor is informed by several studies including:

- Allen Jack and Cottier, (2008) Macquarie Park DCP (now known as Ryde DCP 2010 Part 4.5 Macquarie Park Corridor)
- Aspect Studios,(2008) Macquarie Park Public Domain Technical Manual
- Bitzios Consulting, (2008) Macquerie Park Growth Model: Transport Management Plan
- Space Syntax, (2010) Macquarie Park Baseline Movement Economy Report
- Drew Bewscher and Associates, (2010) Macquarie Park Flood Management Plan
- Coulston, (2012) Ryde integrated Open Space Plan

As detailed in Section 3.1, in 2012 a multi-disciplinary team was engaged by Council to review the abovementioned (excepting the Flood Study) and to recommend:

- Height and Floor Space Retios for inclusion in Amendment 1 to Ryde LEP 2013;
- Practicable refinements to the Street, Pedestrian and Open Space Network Structure Plans in Ryde DCP 2010 based on financial feasibility.
- Architectus planning and urban design
- HillPDA financial feasibility and growth predications
- Bitzios traffic impacts

The MPCPP was then supported by the recommendations outlined in the resultant studies including:

14 JBA = 13637

ATTACHMENT 1

388 - 392 Lane Cove Road, Macquarie Park - Planning Proposal | 2 December 2014

Architectus, (May 2013), Macquarie Park Plan Review Recommendations Paper

- Architectus, (May 2013), Macquarie Park Plan Review Options Paper
- Architectus, (November 2012) Macquarie Park Plan Review Issues Paper

All of the above studies are available on Council's website.

A further site specific study has been undertaken by Group GSA for the site and is included at Appendix A.

This Planning Proposal therefore provides the planning mechanism to support the implementation of the extensive strategic work referenced above for the subject site.

5.2 Is the planning proposal the best means of achieving the objectives or intended outcomes, or is there a better way?

The Planning Proposal is the best way and currently the only way of achieving the intended outcome of increasing commercial space and associated services in the Macquarie Park corridor for the following reasons:

- The Planning Proposal provides incentive for the amalgamation and cohesive redevelopment of the site for a use which is better suited to the employment prospects of Macquarie Park than the existing buildings on the site.
- The Planning Proposal includes an improvement in the public domain, and a widening of Hyundai Drive so as to support two way traffic. Both of these public benefits reflect the objectives of the Macquarie Park comidor in the DCP, which include the provision of a new street network, and an improvement of the connectivity to the Macquarie Park station locations.
- The existing controls on the site, as well as the physical constraints of the existing site do not provide an appropriate incentive to redevelop the site, leaving it in its current state which is inconsistent with the vision of the Macquarie Park corridor.
 - The Planning Proposal facilitates the evolution of Macquaris Park envisaged by Council from a Business Centre to an Urban Centre.
- The utilisation of Clause 4.6 to achieve the increased height and FSR envisaged for the site is considered inappropriate due to the scale of variation required.

Accordingly, a Planning Proposal is seen as the only means of achieving the objectives and intended outcomes for the site.

5.3 Is there a net community benefit?

The Planning Proposal will result in a net community benefit and serve the public interest by facilitating redevelopment of a site currently occupied by low scale uses that are no longer appropriate for the Macquarie Park Corridor with Serviced Apartments and Food and Beverage uses that complement the commercial functions of the Macquarie Park Corridor.

The proposal enables the redevelopment of the site which in turn creates an opportunity to dedicate land on the site for the widening of Hyundai Drive, converting it from a one way lane (5m wide) to a two way road with parking (18m wide). This will facilitate the provision of a fine grain street network and the broader realisation of Council's proposed access network, which has been identified as the solution to Macquarie Park's traffic congestion. Therefore the

JBA 13637 15

ITEM 4 (continued)

ATTACHMENT 1

()

388 - 392 Lane Cove Road, Macquarie Park • Planning Proposal 12 December 2014

uplift in development potential which will allow for the provision of the widened road will have a significant community benefit.

The redevelopment of the site also provides the opportunity for the provision of a vastly improved public domain quality around the site, with any proposed building on the site to facilitate setback areas of high quality open space, including the provision of landscaping. This is a vastly improved outcome to the current situation of the existing buildings on the site providing fancing to the respective boundaries, and allowing for only a narrow footpath area along Lane Cove Road, and no footpath area at all along Hyundai Drive (Figure 14).

Additionally, the proposal will enable some out of hours activation of the area, with the proposal constituting commercial and accommodation uses which are not limited in use to business hours. Accordingly, it is likely that the area surrounding the site will be livened, and the level of passive surveillance arising from the site will increase.



Figure 14 - Existing treatment of the site (left) to Hyundal Drive

16 JBA . 13637

ATTACHMENT 1

388 - 392 Lane Cove Road, Macquaria Park - Planning Proposal 12 December 2014

C

6.0 Relationship to Strategic and Statutory Framework

This chapter outlines the strategic and statutory planning framework within which the development and conservation outcomes for the land have been considered.

6.1 State and Regional Strategic Framework

6.1.1 NSW 2021

NSW 2021 is a 10 year plan to rebuild the economy, provide quality services, renovate infrastructure, restore government accountability, and strengthen our local environment and communities.

The Planning Proposal will implement some of the core goals of the NSW 2021 Plan, including but not limited to improving the performance of the NSW economy, increasing the competitiveness of doing business in NSW.

6.1.2 Metropolitan Plan

The Metropolitan Plan for Sydney 2036 is the foundation for achieving regionwide outcomes in relation to:

- . the economy and employment;
- centres and corridors;
- housing;
- transport;
- environment and resources;
- parks and public places; and
- implementation and governance.

The Metropolitan Plan is an update of the Sydney Metropolitan Strategy which was released by the State Government in 2005. It seeks to provide a framework for meeting the targets in the NSW State Plan relating to integrated transport and land use planning. Specifically the Plan seeks to:

- target development around existing and planned transport capacity;
- · improve local opportunities for walking, cycling and using public transport;
- plan for 770,000 additional homes with a range of housing types, sizes and
- affordability levels for a growing and ageing population;
- locate at least 70% of new homes in existing suburbs and up to 30% in Greenfield areas;
- locate at least 80% of all new homes within the walking catchment of all existing and planned centres of all sizes with good public transport;
- plan for centres to grow and change over time;
- plan for urban renewal in identified centres;
- support clustering of businesses and knowledge-based activities in Major Centres and Specialised centres; and
- increase the proportion of homes within 30 minutes by public transport of jobs in a Major Centre, ensuring more jobs are located closer to home.

JBA - 13637 17

ATTACHMENT 1

388 - 392 Lane Cove Road, Macquarte Park - Planning Proposal 12 December 2014

The Planning Proposal is consistent with the above objectives and targets in that it will deliver new jobs and temporary accommodation within the existing Macquarie Park Specialised Centre which is highly accessible to public transport and existing jobs.

6.1.3 Draft Metropolitan Plan for Sydney to 2031

The Draft Metropolitan Plan for Sydney to 2031 Is the latest draft strategic plan for NSW, which identifies Macquarie Park as a Specialised Precinct of the Central Subregion. The objectives identified for the Macquarie Park Specialised Precinct are as follows:

- Continue to develop as a metropolitan-scale office park with a technology facus in the Global Economic Corridor, supporting and supported by the growth of Macquarie University Research Park, Macquarie Hospital, Macquarie Centre, Macquarie Park and Riverside Corporate Park (and Hospital).
- Expand office space to increase productivity advantages and prioritise office space over housing.

Provide capacity for at least 16,000 additional jobs to 2031.

The proposal meets these objectives through the proposed supporting of jobs growth in Macquarie Park, delivering infrastructure required for the identified growth, and the complementary nature of serviced apartment uses to office uses in the Corridor.

6.1.4 NSW Long Term Transport Masterplan

The NSW Long Term Transport Masterplan has the aim of better integrating land use and transport within metropolitan Sydney. The Transport Masterplan has been prepared to integrate with the draft *Metropolitan Plan for Sydney to 2031*.

The proposed development will serve the objectives of the Transport Masterplan by locating short term accommodation, as well as retail space close to Macquerie Park Reilway Station, This will promote the use of public transport and reduce reliance on private motor vehicles.

6.1.5 Draft Inner North Subregional Strategy

The Draft Inner North Subregional Strategy (Subregional Strategy) provides a further level of detail as to how the targets and objectives contained within the NSW State Plan and the Metropolitan Plan for Sydney will be achieved.

The subregional strategy relates to Ryde, Hunters Hill, Lane Cove, Mosman, North Sydney and Willoughby LGAs.

The subregional strategy gives detailed guidance as to the Sydney Metro Strategy and in particular targets for jobs creation and new dwellings for each Local Government Area. The 2031 targets proposed for the sub-region involve an increase in the employment capacity of the Inner North of 21,000.

The jobs creation target for the City of Ryde is 21,000 new jobs by 2031. Local planning controls must allow the floor space capacity within commercial and industrial land use zones to deliver these targets. The *Inner North Subregional Strategy* identifies Macquarie Park as a specialised centre stating that:

The Department of Planning and Inner North local councils will continue to develop local planning instruments to ensure sufficient land zoned for business and enterprise in locations with high quality transport access, in order to strengthen the importance of the North Sydney to Macquarie Park section of the Global Economic Corridor. Action B1 (within the plan) discusses a range of strategic planning work undertaken by Inner North

18 JBA = 13537

ITEM 4 (continued)

ATTACHMENT 1

388 - 392 Lone Cove Road, Macquarie Park - Planning Proposal (2 Docember 2014

E

local councils that has resulted in new or emerging planning instruments to provide for significant additional commetcial floor space that will support the achievement of employment capacity targets.

As a consequence of its role and significance most of the new jobs in the City of Ryde will be delivered in Macquarie Park.

This Planning Proposal is consistent with the Subregional Strategy in that it will implement the employment growth targets through the provision of floor space capacity within land zoned for commercial purposes in *Ryde LEP 2014*.

6.2 State Legislation

6.2.1 Environmental Planning and Assessment Act 1979

Ministerial directions under Section 117 of the EP&A Act set out a range of matters to be considered when preparing an amendment to a LEP. The relevant Section 117 directions for this Planning Proposal have been outlined in Table 1 below.

Table 1 - Consistency with Section 117 Directions

Ministerial Directions			
	Yes	No	N/A
Employment and Resources	10.45	e dise indi eng	si ka
1.1 Business and Industrial Zonos	Y		
1.2 Rural Zones			N/A
1.3 Mining, Petroleum Production and Extractive			N/A
1.4 Oyster Agriculture		100111-001	N/A
1.5 Rural Lands			N/A
Environment and Hentage	Mes.	LO PECE R	VIII O
2.1 Environment Protection Zones	Y		N/A
2.2 Coastal Protection			N/A
2.3 Heritage Conservation	Y		
2.4 Recreation Vehicle Areas	Y		
Housing, Infrastructure and Ur	ban Deve	lopment.	
3.1 Residential Zones			N/A
3.2 Caravan Parks and Manufactured Home Estates			N/A
3.3 Home Occupations			N/A
3.4 Integrating Land Use and Transport	Y		
3.5 Development Near Licenced Aerodromes			NJA
3.6 Shooting Ranges			N/A
Hazard and Risk Con	30.48		6.365
4.1 Acid Sulphate Soils	Y		
4.2 Mine Subsidence and Unstable Land	- 2		N/A
4.3 Flood Prone Land	Y		
4.4 Planning for Bushfire Protection			N/A

JEA- 13637 19

ITEM 4 (continued)

ATTACHMENT 1

388 - 392 Lane Cove Road, Macquarie Park - Planning Proposal 12 December 2014

5.1 Implementation of Regional Strategies	- yı -		N/A
5.2 Sydney Drinking Water Catchments	1.1		N/A
5.3 Farmland of State and Regional Significance on the NSW Far North Coast			N/A
5.4 Commercial and Retail Development along the Pacific Highway, North Coast			N/A
5.8 Second Sydney Airport: Badgerys Creek			N/A
Local Plan Making		12333700	a starts
6.1 Approval and Referral Requirements	Y		
6.2 Reserving Land for Public Purposes			N/A
8.3 Site Specific Provisions	Y		
Metropolitan Planning	設めた	110.18	1.00255
7.1 Implementation of the Metropolitan Plan for Sydney 2036	Y		

6.3 Local Strategic Framework

The following section provides a summary of the local strategic framework.

6.3.1 The City of Ryde 2025 Community Strategic Plan

The Community Strategic Plan sets the vision for the City of Ryde as "the place to be for lifestyle and opportunity at your doorstep" (Page 9). The plan has seven outcome areas – defined through community consultation – that guide city improvements, Council policy and city planning. The seven outcome areas are City of Prosperity, City of Liveable Neighbourhoods, City of Wellbeing, City of Environmental Sensitivity, City of Connections, City of Harmony and Culture, City of Progressive Leadership.

The proposal is considered to be desirable in regards to the strategic objectives of the City of Ryde through the location of development within the Macquarie Park corridor which will support nearby office uses, as well as be located close to high quality public transport. The proposal also provides the additional public benefits which are detailed in Section 7.4, and include the widening of Hyundai Drive, the upgrade of the public domein around the property, and an increase in the out of hours activity within Macquarie Park.

6.3.2 Draft City of Ryde Economic Development Plan

On 17 October 2014, Council exhibited the *Draft City of Ryda Economic Development Plen* (the Draft Development Plan). This plan has been prepared to "stimulate the local economy and support jobs and business growth in the *community*", and includes a number of key strategic goals for economic development within the Ryda Local Government Area. The goals which are considered relevant to the proposal are listed as follows.

Goal 1: Macquaria Park continues to attract new businesses and a talented workforce.

Goal 4: Job seekers find work locally via employment services, vocational training and work experience opportunities.

20 JBA . 13837

ATTACHMENT 1

ITEM 4 (continued)

388 - 392 Lans Cove Road, Macqueris Park • Planning Proposal 12 December 2014

C

Goal 5: People can freely move into, out of, and around the City of Ryde using modes of transport that are sustainable.

Goel 6: Market investment opportunities and permit a variety of activities in the city's employment and industrial lands.

The proposal is considered to be highly compatible with the goals of the Draft Development Plan as it will lead to the creation of jobs within Macquarie Park, the provision of commercial space and short term accommodation which will complement the office uses of Macquarie Park, and is located in an area close to a high quality public transport network.

6.4 State and Regional Statutory Framework

This section summarises relevant State legislation that applies to the planning of the land.

Environmental Planning and Assessment Act 1979 The Environmental Planning and Assessment Act 1979 (the EP&A Act) and the 2000 Regulation set out amongst other things the:

- requirements for rezoning land;
- requirements regarding the preparation of a local environmental study as part of the rezoning process;
- matters for consideration when determining a development application; and
- approval permits and/or licences required from other authorities under other legislation.

This planning proposal has been prepared in accordance with the requirements set out in section 65 of the EP& A Act in that it is explains the Intended outcomes of the proposed instrument. It also provides justification and an environmental analysis of the proposal.

SEPP 55 - Remediation of Land

SEPP 55 aims to promote the remediation of contaminated land for the purpose of reducing the risk of harm to human health or any other aspect of the environment. It specifically requires consideration when rezoning land and in determining development applications, and requires that remediation work meets certain standards and notification requirements.

Given the historical uses of the site it is considered that the site has a potential for contamination. A phase 1 environmental assessment will be submitted with any future development application demonstrating that the site is or can be made suitable for the proposed use. The submission of the Phase 1 assessment with a DA is considered suitable given that this Planning Proposal does not seek a change in zoning or permissible land uses.

State Environmental Planning Policy (Infrastructure) 2007 State Environmental Planning Policy (Infrastructure) 2007 aims to facilitate the effective delivery of infrastructure across the State and identifies matters to be considered in the assessment of development adjacent to particular types of infrastructure development.

The proposal has a frontage to Lane Cove Road, which is a classified road. Additionally, the Hyundai Drive works proposed will affect Lane Cove Road. Accordingly, the future DA will require the concurrence of Roads and Maritime Services.

JEA. 13637 21

ITEM 4 (continued)

ATTACHMENT 1

383 - 392 Lane Cove Road, Macquerie Perk - Plenning Proposal 12 December 2014

6.5 Local Statutory Framework

Ryde Local Environmental Plan 2014

Ryde Local Environmental Plan 2014 is the key environmental planning instrument that applies to the site.

Ryde LEP 2014 transferred the Macquarie Park Corridor land use zoning Height and Floor Space Ratio from Ryde LEP 2010 (with minor emendments). Ryde LEP zones the site B3 Commercial Core with a maximum height of 37m and FSR of 2:1.

The LEP includes specific objectives and development standards that apply to sites within Macquarie Park Corridor, including car parking rates for commercial development, and the size of retail tenancies.

Ryde Development Control Plan 2014

Ryde Development Control Plan 2014 (Ryde DCP) provides detailed design guidelines to give support to the LEP. The objective of the DCP is to promote design excellence through redevelopment; to expand and improve the public domain and to improve vehicular, pedestrian and cycle permeability within the Macquarie Park Corridor. To achieve this Ryde DCP Part 4.5 Macquarie Park Corridor includes a Structure Plan comprised of four elements:

- Built Form Structure Plan
- Street Network Structure Plan
- Open Space Network Structure Plan
- Pedestrian Network Structure Plan and consistent controls

Ryde DCP Part 4.5 Macquaria Park Corridor Built Form Structure Plan locates density and tallest buildings at the rail stations.

Ryde DCP Part 4.5 Macquarie Park Corridor Access Structure Plan proposed new roads to address congestion and improve the amenity of the area by:

- Creating greater permeability (more ingress and egress points).
- More roads that provide route options for traffic with the effect of reducing evening peak queues at intersections.
- Reducing block size so that it is easier to walk around the Macquarie Park Corridor which will facilitate public transport usage.
- Creating new streets that provide opportunities for subdivision and new street addresses for buildings.

The proposal will incorporate the dedication of part of the site so as to enable the two way operation of Hyundai Drive, in line with the provisions of the structure plan.

Ryde DCP Part 4.5 Macquarie Park Corridor - Built Form Structure Plan The Built Form structure plan focuses on the character and height distribution of built form within the Macquarie Park Corridor. Waterloo Road is established as the premier street in the hierarchy of streets in the Macquarie Park Corridor. Emphasis le placed on the rail station precincts and the areas adjoining both existing and proposed parks.

The site is located within the "Macquarie Park Station Precinct", for which the desired character is stated as follows:

22 JBA 13637

ATTACHMENT 1

ITEM 4 (continued)

388 - 392 Lane Cove Roed, Macquerie Park - Plenning Proposal 12 December 2014

0

0

The area is expected to accommodate mainly office space as well as ancillary uses that support and enhance the liveability of the place. Active uses will be located facing streats and public areas, enhancing the vibrancy of the public domain and creating a local activity centre within the wider Macquarie Park Corridor area.

The proposal is considered to echieve this desired character through the provision of uses which complement the Macquarie Park Contidor, in a location close to Macquarie Park Railway Station which includes the provision of ground floor active uses.

Ryde DCP Part 4.5 Macquarie Park Corridor - Street Network Structure Plan The Street Network Structure Plan proposes a street hierarchy and additional streets. Type 1, 2 and 3 streets have different public treatments which are outlined in the Macquarie Park Public Domain Technicel Manual.

Ryde DCP Part 4.5 Macquarie Park Corridor - Open Space Network Structure Plan The Open Space Structure Plan proposes open space networks that are integrated with flood management. The open space incorporates Water Sensitive Urban Design (WSUD) approaches in addition to more traditional engineered solutions that include piping stormwater. The open space network provides passive recreation space for the 55,000 workers who will be located in Macquarie Park. It is noted no open space is identified on the site.

JBA = 13637 23

ITEM 4 (continued)

ATTACHMENT 1

388 - 392 Lane Cove Roed, Macquarte Park • Planning Proposal 12 December 2014

7.0 Environmental Analysis

This chapter of the Planning Proposal draws on the work undertaken by Council and its specialist consultants, as well as the Proponent's consultants. An assessment of the key environmental issues associated with the Planning Proposal are discussed below.

7.1 Built Form

The proposed increase in height and FSR are consistent with the amended built form controls in the MPCPP, and will be consistent with Council's desired built form character for the area.

As illustrated in the indicative concept provided (see Section 4 and Appendix A), the FSR is proportionate to the height control and will produce a slender tower that is capable of complying with Council's detailed DCP controls on the site.

As the amended height and FSR reflect the desired built form and future development standards in the Corridor, it is considered appropriate for the subject site and will not have any adverse built form impacts. The impact of the additional overshadowing created by the development is considered in Section 7.2 below.

7.2 Overshadowing

Shadow studies are included as part of the Architectural Report prepared by Group GSA at Appendix A. In order to consider the 'worst case' scenario, the studies model the shadow impact of the full LEP envelope, however it is noted that because of the FSR development standard it would never be possible to develop a building of this bulk and scale.

The shadow studies demonstrate that whilst the proposed increase in height will cast additional shadows that largely fall on roads or the roofs of other commercial buildings and will have no adverse environmental impacts. Specifically the shadow does not fall on any existing or proposed public open space areas.

7.3 Traffic Generation

City of Ryde commissioned Bitzlos Consulting Pty Ltd to prepare a Traffic Study for the entire Macquarie Park Corridor as part of the background work undertaken to support the MPCPP. The purpose of the Traffic Study was to ascertain the projected growth of the Macquarie Park Corridor up to 2031 by modelling the impacts of an increase in FSRs across the corridor, including 3:1 for the subject site.

The Study was underpinned by the assumption that the growth would be supported by the widening of Hyundai Drive to 6m to permit 2-way traffic movements, as within this Planning Proposal.

In the context of Council's study, a detailed assessment of the impact arising from this planning proposal has been undertaken by Parking and Traffic Consultants Pty Ltd, and has been provided at Appendix C. The report analyses the traffic which would be generated by a commercial development on the site under the current FSR control of 2:1, as well as a commercial development on the site including an increase in the FSR to 3:1, and the traffic generation of the future intended serviced apartment use. A summary of the AM peak (worst case) trip generation is provided in Table 1.

24 JBA . 13637

ITEM 4 (continued)

ATTACHMENT 1

388 - 392 Lane Cove Road, Macquarle Park = Planning Proposal | 2 December 2014

C

Table 2 - Summary of the AM peak trip generation

Scenaria	Trio Rate	AM Peak Trips	
Existing	RMS	16	
2:1 Commercial	RMS	95	
3:1 Commercial	RMS	154	
3:1 Serviced Apartments	Survey	31	

Noting that the impacts of an increase in 3:1 were modelled and found to be acceptable as part Council's MPCPP, the results presented in Table 1 demonstrate that the intended future development of the site for serviced apartments, with an FSR of 3:1 would generate significantly less trips in the AM peak than that generated by a commercial development with an FSR of 3:1.

7.4 Public Benefits of Proposal

Road Network Improvements

A significant benefit of the proposal will be in regards to the dedication of a road reserve in order to widen Hyundai Drive. This will increase the width of Hyundai Drive from the existing single lane traffic flow to a two lane road. This will also enable a lane of parking within the road reserve.

Public Domain Improvements

The existing development on the site does not present well to either Lane Cove Road or Hyundai Drive, with fences around the perimeter of the site. The proposed increase in height and FSR will provide opportunities for public domain improvements which will otherwise not be realised. As part of the dedication of the road, a pedestrian footpath will be provided along the northern side of Hyundai Drive, which currently does not exist. The changes in controls also enable a tower form on the site, which accordingly provides the potential for a more generous public domain area along Lane Cove Road frontage. This area provides a through site link which entails an alternative route for pedestrians to move between the Station and the development to the north, separated from the heavy traffic on Lane Cove Road.

Increased Economic Activity

As demonstrated in Section 5.0 of this report, the proposal will see an increase and improvement in the quality and quantity of commercial floor space on the site, in a location where such floor space is well suited. This will in turn increase the likelihood of employment generation on the site as opposed to the scenario under the draft LEP.

The proposal will also increase the supply of short term accommodation within the Macquarle Park Corridor, which will supports other commercial uses within the precinct, making it more desirable for business to locate within the centre.

Increased Vibrancy of the Macquarie Park Corridor

The proposal will contribute to the vibrancy of Macquarie Park by increasing the opportunities for out of hour's activation through the short-term accommodation being provided on the site, and range of complimentary uses such as the café and restaurant.

25 JBA = 13637

ITEM 4 (continued)

ATTACHMENT 1

 \bigcirc

388 - 392 Lane Cove Road, Macquarle Park - Planning Proposal 12 December 2014

8.0 State and Commonwealth Interests

There are no significant Commonwealth or State interests in the Planning Proposal other than the general objective to achieve an appropriate planning and development outcome on the site consistent with the State's regional and subregional strategies strategic planning framework described above.

8.1.1 Public Infrastructure

It is understood that the existing infrastructure in the Macquarie Park Corridor has the capacity to accommodate development on the site, subject to any necessary expansion and augmentation at the detailed application stage.

This proposal seeks to implement the widening of Hyundai Drive to allow for it to be converted into a two street along the length of the site. The road widening is consistent with Council's proposed access network in the MPCPP, which is seen as the key element in dispersing the traffic and reducing congestion within the Macquarie Park Corridor. The Planning Proposal seeks to capture the value of the road dedication in the uplift in development potential across the site.

The development is in close proximity to Macquarie Park Station. It is accordingly in the interest of the State Government to intensify development in close proximity to this strategic transport hub and thereby increase viable patronage of this significant infrastructure investment. It is noted that the indicative development provides a through site link which will enhance pedestrian connectivity through Macquarie Park Station, thereby encouraging further petronage of the public infrastructure.

8.1.2 Consultation with State and Commonwealth Authorities

Department of Planning and Environment

Starln met with the Department on 9 October 2014 to discuss the future site specific Planning Proposal. The Department indicated its in-principle support for the amendments being considered.

RMS

Starin met with the RMS on 7 November 2014 to discuss the future Planning Proposel, specifically the impact of the widening of Hyundai Drive and potential left in / left out operation of the road. The RMS also indicated its in-principle support for the amendments being considered.

Commonwealth Authorities

No formal consultation has at the time of writing this Planning Proposal been undertaken with Commonwealth authorities. Where necessary, consultation with relevant authorities will be undertaken as required in accordance with initial Gateway determination.

26 JBA # 13637

• City of Ryde Lifestyle and opportunity @ your doorstep

Council Attachments Page 31

ITEM 4 (continued)

()

ATTACHMENT 1

388 - 392 Lane Cove Road, Macquarie Park - Planning Proposal 12 December 2014

9.0 Community Consultation

It is proposed that in accordance with 'A guide to preparing local environmental plans' that the Planning Proposal undergo a 28 day public exhibition period. It is noted that confirmation of the public exhibition period and requirements for the Planning Proposal will be given by the Minister as part of the LEP Gateway determination.

ITEM 4 (continued)

ATTACHMENT 1

389 - 392 Lane Cove Road, Macquaria Park # Planning Proposal 12 December 2014

10.0 Conclusion

This Planning Proposal seeks amendments to Ryde LEP 2014 maximum height and FSR development standards consistent with those proposed under Council's MPCPP.

The Planning Proposal has come about as a result of delays with Council's Planning Proposal, and will enable the Proponent to lodge a DA In the near future to redevelop its site in a manner consistent with Council strategic vision and envisaged built form.

The report has demonstrated that the proposal would be in the public interest for the following reasons:

- The future development would be consistent with State, Subregional and local planning strategies for the Macquarie Park Comidor in that it will provide a complementary business use to support the commercial functions of the centre.
- The resultant building envelope will not generate any unacceptable environmental impacts in relation to built form or overshadowing.
- The proposal will enable the widening of a local access street for two way operation, thereby facilitating traffic and pedestrian improvements in the Macquarie Park Corridor.
- The development will provide public domain improvements, enhancing pedestrian connectivity around the Station Precinct and encouraging use of the public transport infrastructure. The proposed public domain improvements will also provide for a friendly social and business experience on the site.
- The proposal would not generate any adverse impacts on the operation of the surrounding road network.
- The proposal will contribute towards the vibrancy of the Macquarie Park Corridor, and the evolution of Macquarle Park into an Urban Centre.

With the above in mind we believe the proposed amendments to the LEP, which are consistent with Council's own MPCPP, are appropriate and that the Planning Proposal should be supported by Council.

28 JBA - 13637





Attachment 1 – 388 to 392 Lane Cove Road, Macquarie Park - Planning Proposal

City of Rydc Lifestyle and opportunity. @ your doorstep

Council Attachments Page 34

ATTACHMENT 1

ITEM 4 (continued)



RULE PAUL ATVISION DI

City of Ryde Lifestyle and opportunity @ your doorstep

Council Attachments Page 35

ITEM 4 (continued)

Ō

SAN TIME BURDE OF

O LADONALA

ATTACHMENT 1

0

CONTENTS PLANNING CONTROLS SITE ANALYSIS

PROPOSED BUILT FORM SOLAR SHADOW STUDY PLANNING EVELOPE 16 SEPTEMBER 2014

FOR STARIN PTY LTD

388 MA(

w

392 LANE CO DUARIE PARK


VE ROAD

0

Attachment 1 - 388 to 392 Lane Cove Road, Macquarie Park - Planning Proposal


City of Ryde Lifestyle and opportunity @ your doorstep

Council Attachments Page 36



ن

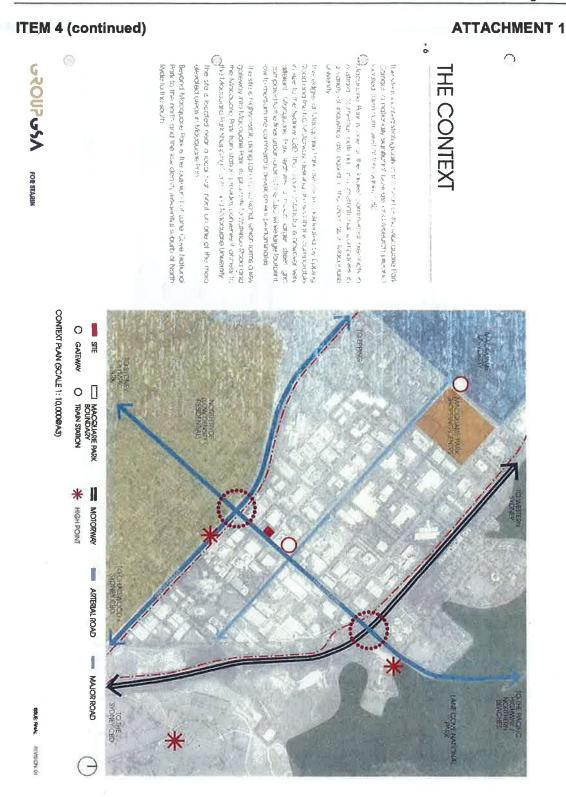
City of Ryde Lifestyle and opportunity @ your doorstep



ATTACHMENT 1

Attachment 1 - 388 to 392 Lane Cove Road, Macquarie Park - Planning Proposal






ATTACHMENT 1

0





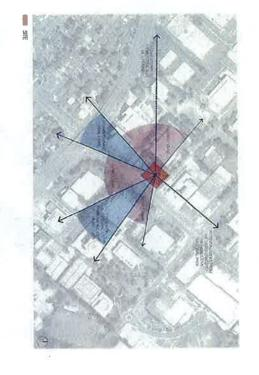
The Work development currate ran, but loatines a several industriation of the development of a around with its own predicting but with a time there grav. Combined with the Identitiooffilian a pedeletion rugh density, activate predicted with a time there grav. Combined with the Identitiooffilian at pedeletion through site times, the curriting environ is more inermediate and pedelition transition (doic).

ne DCP usu laenings litre area.vitrol is new Centrul Park and an open space coindor along Coolingo

Street to improve the public uper spone provision issue must revisive in



7.




development. There will also be district views to Macquiarie Park, surrounding areas and bustvand. If the height units set torth in Ryde Loca/Environmentat/Rian 2013 Draft (Amsinament/No. 1) Macquiarie Park: Carridor are, adopted, patential views to Lane Covie National Park to the north is likely. To be blocked by any luture development that takes advantage of these pipposed contrats.

Clven its location near a local high paint and relatively low-nee development in the vicentry, the site will beely have good quality long distance views to the Sydney CBD (with glimpses of the Sydney Harbaur bridge likely). Sydney Olympic Park, and the Blue Mauntains from the higher floors of the proposed

PROPOSAL : 353 - 392 LANS COVE ROAD, MACSHARE RANK





ISSUE FINAL D NOTABE

Į

PROPOSED DCP THROUGH-SITE LINKS

TEM	4 (contin	ued)					ATTACHMENT
GQUE TRUAL REVOICON OT	3		 Min 15% of open space to be deep soli will ru min, dayuli rul 2mrunid min, dimembras of 10m by 20m Min 30% of the site to be ionois-upped area 	 Setback: Front + ade = fm, Rear = I(m) The injude Development Control Plan 2010 identifies The Lone Cover Road translogie as a attical building alignment where 85% of the translogie should be putit to this sufbook. The Ryde Development Control 2012 (Centifies Hyundo) D(hertor watering 	The site is zoned "33 (commercial" under the Rate Local Environmental Pan 2010 The Ryce (cool Environmental Pan 2010 contently permits development with an FSR of 2:1 und mount in tradition backtor of 37m	Below is a summary of key planang, contrat that autentity apply to the site that have shaped the design	EXISTING PLANNING CONTROLS
PLAAN	SETBACK CONTROLS (SCALE 1: 500@A3)	J.	DEVELOPABLE	- And			, , ,

PLANNING FROPOLAL ; 348 - 372 LANS COVIERDAD, MACRELARIS PLAN

LANK COLE ROAD

Θ

DEVELOPASLE AREA

EXISTING TREES

Attachment 1 - 388 to 392 Lane Cove Road, Macquarie Park - Planning Proposal

HYUNDAI


0.

City of Ryde Lifestyle and opportunity @ your doorstep

Council Attachments Page 42




City of Ryde Lifestyle and opportunity @ your doorstep



Attachment 1 - 388 to 392 Lane Cove Road, Macquarie Park - Planning Proposal


Council Attachments Page 44




City of Ryde Lifestyle and opportunity @ your doorstep






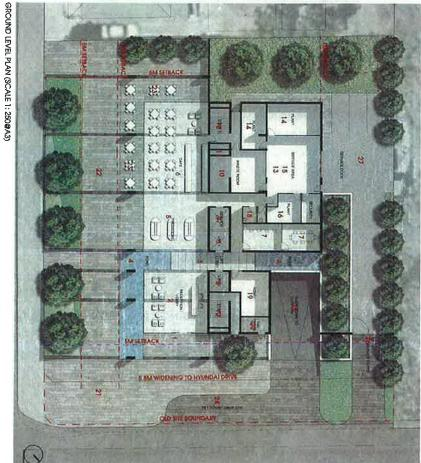


City of Ryde Lifestyle and opportunity @ your doorstep




Council Attachments Page 48





BELT THUS INVISON DI

City of Ryde Lifestyle and opportunity @ your doorstep



Council Attachments Page 50

NOE1

21. CERES



SSUE: RNAL REVISION: DI

69

25

1000

510

HOUSE ATTANA

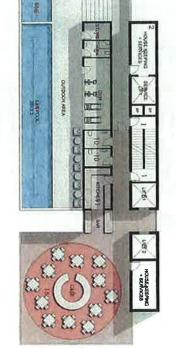
SSUE FINAL

ROVISION" DI

FLANHING FROPOGAL: 388 - 392 LANE COVE ROAD, MACGUARE MARK B URONNAN

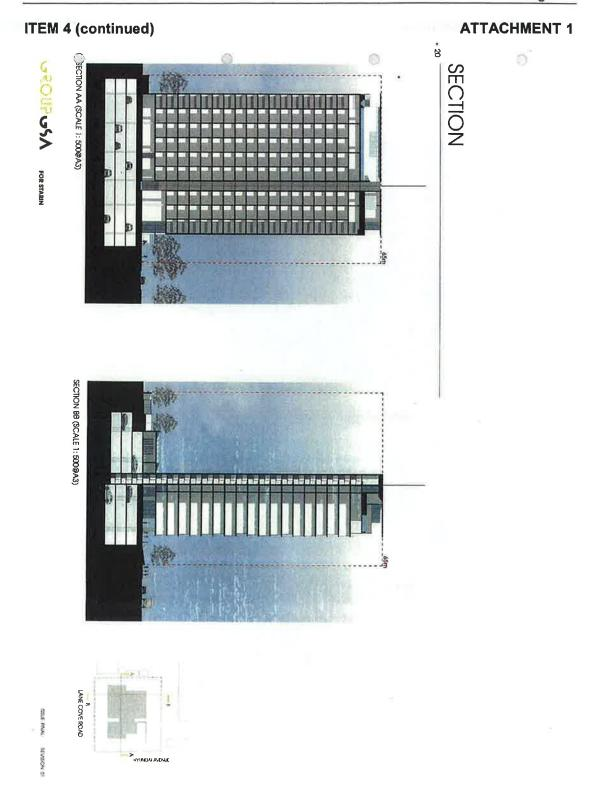
ATTACHMENT 1







- 61

LEVEL 18 FLOOR PLAN - POOL + BAR (SCALE 1: 200@A3)




City of Ryde













ITEM 4 (continued)

REVISION DI








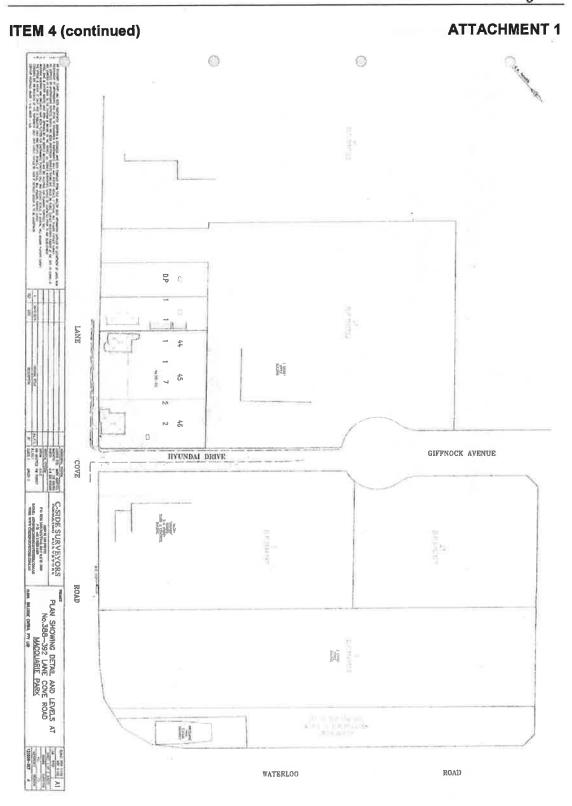


ITEM 4 (continued)

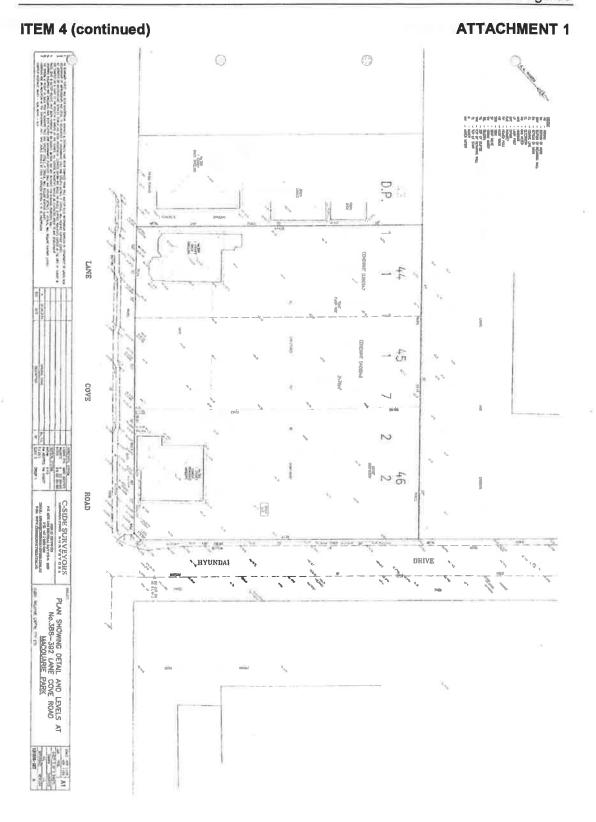
ATTACHMENT 1













ITEM 4 (continued)

ATTACHMENT 1

6		
ĩ		
	PARKING & TRAFFIC	
	pring excess the righ watable about	
	Client	29
ė –	STARIN C/o GroupGSA Architects	
	Project	
	STARIN at Macquarle Park 388 – 392 Lane Cove Road, Macquarle Park	
	(Ref. No. T2-1176)	
	2	
7	.4	
	Date Contact 25th November 2014 Monica Yee Issue 2 02-8920 0800 0411 490 813 monica.yee@parkingconsultants.com	
6	ş	

ATTACHMENT 1

Propo	sed Serviced Apartments	November 2014
	392 Lane Cove Road, Macquarle Park	Issue 2
	TABLE OF CONTENTS	
i in	troduction	
1.1	Project Summary	
1.2	Purpose of this Report	
2 Pr	oposal	
2,1	Development Site	
2.2	Planning Proposal	
8 Ex	isting Transport Facilities	
3.1	Road Hierarchy	
3.2	Public Transport	
3.3	Bike Plan	
3,4	Pedestrian Access	
3.5	Existing Traffic Generation	
4 De	evelopment Traffic Assessment	
4.1	Draft LEP Development Traffic Generation Provision	
4.2	Planned Development Traffic Generation Provision	
4.3	Planning Considerations	
5 Ac	cess and Road Widening	
5.1	Vehicular Access	
5.2	Sight Distance	
5.3	Car park Arrangement	
5.4	Servicing and Loading Provisions	

• Copyright - Parking & Traffic Consultants



ITEM 4 (continued)

ATTACHMENT 1



1 Introduction

 \bigcirc

 \bigcirc

1.1 Project Summary

Parking and Traffic Consultants (PTC) have been engaged by Group GSA Australia on behalf STARIN, to prepare a Traffic and Parking Assessment to accompany a Planning Proposal application to City of Ryde (Council). The Planning Proposal seeks to increase the floor space ratio (FSR) from a ratio 2:1 to 3:1. Following approval of the Planning Proposal a Development Application (DA) will be prepared for a high rise residential serviced apartment development at 388-392 Lane Cove Road, Macquarie Park, NSW as shown in Figure 1 below.



igure 1 - Site Location (Source: Group GSA Starin Apartments Pre-DA Report, 2014)





PARKING & TRAFFIC

ITEM 4 (continued)

ATTACHMENT 1

				e through insults above	(
	osed Serviced A - 392 Lane Cove			November 2014 Issue 2	
1.2	Purpose of th	nis Re	port		
This re	port presents	the f	pliowing considerations in relation to this planning proposal:		
	Section 2	2	A description of the project,		
9	Section 3	-	A description of the road network serving the development prope	rty,	
•	Section 4	•	Determination of the traffic activity associated with the developm proposal,	ent	
4	Section 5	-	Assessment of the proposed access arrangements, and		C
-	Section 6	-	Conclusion		4 a

Copyright - Parking & Traffic Consultants Pty Ltd

Page 4

O

ATTACHMENT 1

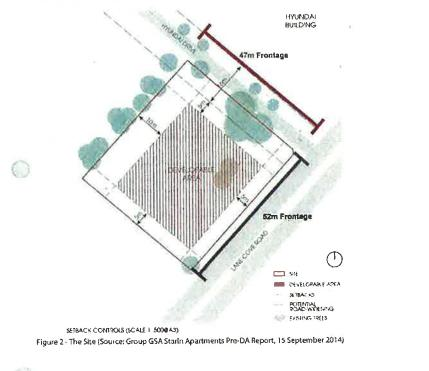
~	PARKING & TRAFFIC
	A way account in sigh worker and a
Proposed Serviced Apartments	November 2014
388 – 392 Lane Cove Road, Macquarie Park	issue 2

2 Proposal

2.1 Development Site

The development site is located to the west of Lane Cove Road in Macquarie Park within an area that houses nationally significant businesses and a research precinct. The subject site occupies a site area of approximately 2,477sqm and accommodates 2 existing single storey brick cottages, separated by a hardstand area. The site is considered square in shape with a 52m frontage along Lane Cove Road and a 47m frontage along Hyundai Drive as shown in Figure 2.

The land is zoned B3 Commercial Core under the Ryde Local Environmental Plan 2014 (the LEP) which permits serviced apartments with consent. The LEP permits a Floor Space Ratio of 2:1. This Planning Proposes to increase the FSR from 2:1 to 3:1. An increase to the FSR and an increase to the height may have the potential to involve a higher traffic activity subject to the proposed land use. This aspect of the proposal is described in section 4 of this report.



© Copyright - Parking & Traffic Consultants Pty Ltd



ATTACHMENT 1

Page 6

	PARKING & TRAFFIC
	Newly necess the right which where
Proposed Serviced Apartments	November 2014
388 – 392 Lane Cove Road, Macquarie Park	Issue 2

2.2 Planning Proposal

The proposal is to permit the development yield of the site to increase from 2:1 to 3:1, with the Intent of developing a serviced apartment building at 388-392 Lane Cove Road. Following approval of the Planning Proposal, the development proposal involves the demolition of the existing standalone structures to construct a 18 Storey serviced apartment building on the site. This will result in a 65m high building with an approximate Gross Floor Area (GFA) of 8,174sqm.

This development will include:

- 🛸 148 Units (with a typical floor area of 418sqm),
- 185 sqm of commercial floor area consisting of a Lobby Reception, Business Centre, and Administration Office,
- 175 sqm of retail floor area on ground level allocated for a café & providore, and 3 basements catering for up to 107 parking spaces.

Details of the proposal are presented on the architectural drawings prepared by GroupGSA which are included as Attachment A.

Copyright – Parking & Traffic Consultants Pty Ltd

ATTACHMENT 1

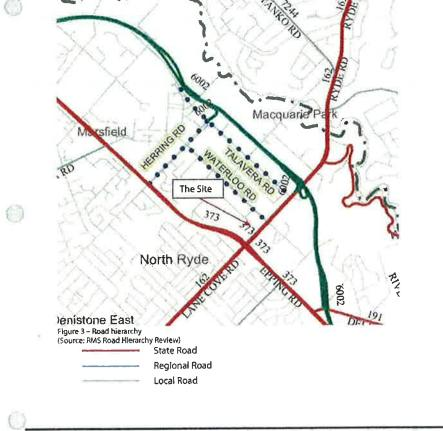


3 Existing Transport Facilities

3.1 Road Hierarchy

The subject development site is located in the suburb of Macquarie Park situated in the Local Government Area (LGA) of the City of Ryde.

The road network servicing the area comprises of a number of local roads, making the site easily accessible from different regions of the metropolitan area. The road network in this area also comprises of local streets providing direct access to the surrounding retail, commercial and residential land-use.



O Copyright - Parking & Traffic Consultants Pty Ltd

PARKING & TRAFFIC

ITEM 4 (continued)

ATTACHMENT 1

	countern (
	Sec. of a second second second second second
Proposed Serviced Apartments	November 2014
388 – 392 Lane Cove Road, Macquarie Park	lssue 2

The NSW administrative road hierarchy comprises the following road classifications, which align with the generic road hierarchy as follows:

🛸 State Roads - Freeways and Primary Arterials (RMS Managed)

🏁 Regional Roads - Secondary or sub arterials (Council Managed, Part funded by the State)

Second Se

The road network serving the site includes:

Lane Cove Road Is classified as a State Road and forms part of the north-south arterial route within the Macquarie Park Corridor. It provides direct access into properties at 388-392 Lane Cove Road from the northbound carriageway. Within the vicinity of the Macquarie Park, the carriageway generally carries three traffic lanes in each direction. It has a posted speed limit of 70km/hr and no on-street parking is permitted in both directions.

Epping Road is classified as a State Road and forms part of the east-west alignment along the southern side of the Macquarie Park Corridor. Within the vicinity of the site, it provides 3 lanes of traffic in each direction. The road has a posted speed limit of 70km/hr and no on-street parking is permitted in both directions.

Waterloo Road is classified as a Regional Road and provides east-west alignment through the centre of the Macquarie Park Corridor. Within the vicinity of the site, the carriageway generally carries two traffic lanes in each direction. Time restricted on-street parking is permitted and has a posted speed limit 60k/hr.

Hyundal Drive is classified as a local road and provides secondary one way access from Lane Cove Road to Giffnock Avenue. The link road has a 7T vehicle load restriction with no on-street parking permitted.

Giffnock Avenue is classified as a local road and links with Hyundai Drive at a round-a-bout intersection. The road travels In a west direction where it meets Lyonpark Road, where it re-connects back onto Epping Road creating a localised circulation route. Within the vicinity of Macquarie Park, the road carries 1 lane of traffic in (each direction. It has a posted speed limit of 50km/hr with time restricted on-street parking permitted.

Copyright - Parking & Traffic Consultants Pty Ltd

ATTACHMENT 1

	PARKING & TRAFFIC
	priving success through wheats a dies
Proposed Serviced Apartments	November 2014
388 – 392 Lane Cove Road, Macquarie Park	Issue 2

3.2 Public Transport

The site is within a highly accessible location within a short walking distance to public transport by bus and trains and is further discussed below.

Trains

The closest station, Macquarie Park is situated approximately 130m north of the site as shown in Figure 4. The railway station can be directly accessed from Lane Cove Road.



Figure 4 - Location of Macquarie Park Railway Station and Bus Stops relative to the Development Site (Source: Googlemaps, 2014)

Buses

As shown in Figure 4, a bus stop is located on the west side of lane cove road is approximately 50m north of the site servicing as an inbound bus route to Macquarie Centre. On the east side of Lane Cove Road a bus stop is located servicing outbound bus routes from Macquarie Centre. These bus stops service approximately 9 different bus routes operated by various bus operators. These routes provide access the greater reaches of the Sydney Metropolitan areas such as Hurstville, Castle Hill, Chatswood, and Strathfield.

© Copyright - Parking & Traffic Consultants Pty Ltd

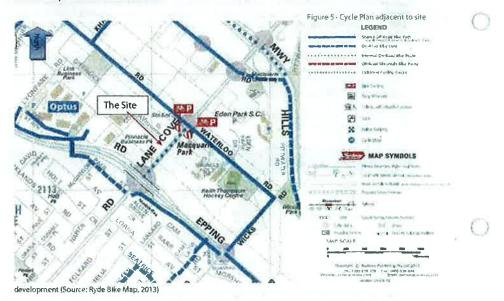


ATTACHMENT 1

	PARKING & TRAFFIC
	private march barry to which the second
Proposed Serviced Apartments	November 2014
388 – 392 Lane Cove Road, Macquarie Park	issue 2

3.3 Bike Plan

The City of Ryde encourages residents and visitors to the cycle within the LGA. The Council has formed Bicycle Council advisory committees to assist with the adoption of the Community Strategic Plan and Delivery Plan. These plans identify a number of goals and strategies to provide Improved connections and accessibility through the LGAs suburbs, centres, open spaces and places through improving public transport and car accessibility. In reviewing this strategic goal, a bicycle plan has been developed to illustrate existing on and off street cycling routes. For this development site, an informal on-road bike route is available on Lane Cove Road which provides access to the greater Sydney road network. Figure 5 shows available cycle facilities adjacent to the development within 500m.



3.4 Pedestrian Access

A footpath is provided in front of the site along Lane Cove Road northbound carriageway. It is exposed to heavy traffic and lacking shelter, resulting in a lack of desirability for pedestrians to use this.

3.5 Existing Traffic Generation

The traffic generation of the existing development was established based on the standard practice of referencing published data.

Copyright - Parking & Traffic Consultants Pty Ltd

Council Attachments Page 71

ITEM 4 (continued)

6

ATTACHMENT 1

0		PARKING & TRAFFIC
102		printing manager that my a manafer where
	Proposed Serviced Apartments	November 2014
	388 - 392 Lane Cove Road, Macquarie Park	Issue 2

The RMS (formally the RTA) Guide to Traffic Generating Developments (2002) (the guide) published by the NSW Roads and Maritime Services (RMS) provides a common approach for decision making and traffic planning and is commonly used where there is limited base data available. The Guide provides specific rates for specific land uses.

An update to the Guide with revised traffic generation rates is provided in Technical Direction 13/04. This presents the traffic generation rates for a number of land uses based on the surveys undertaken more recently.

The existing development at 388-390 Lane Cove Road is the CMS Plant Hire Office that is approximately 80% occupied by heavy earthworks equipment. As the sites primary use is to store equipment onsite, it can be considered that the site operates as a light industrial facility rather than a commercial office establishment. The existing development at 392 Lane Cove Road is an existing standalone dwelling. In both instances, the RMS Guide indicates that the PM Peak access period would cater for the highest traffic generation from these developments.

The AM and PM Peaks relate to the periods on the road network which are likely to generate the highest traffic activity during the day. This is associated with commuters travelling to and from work. Based on a traffic movement survey for a development in Macquarie Park performed in 2009, It indicates that AM Peak occurs between 7:45am to 8:45am and the PM Peak occurs between 15:30 to 16:30.

The traffic generation rates for the existing land-uses and the resulting vehicular trips generated from these sites are shown in Table 1 below:

Site	Use	Area sqm (approx.)	Traffic Generation Rate	Total Trips
388-390 Lane Cove Road (CMS Plant Hire)	Industrial (including storage)	1,530 (306 GFA)	1 per 100sqm GFA	3.06 (3)
392 Lane Cove Road	Standalone Dwelling	850	0.85	1 (1)
	Total Area:	2,380	Total In/Out Movements	4

Table 1 Calculated Existing Territic Connecting has a don avisting load use

The calculations associated with the CMS operation and residential dwelling Indicate that up to 4 vehicles associated with the site during the PM Peak.

Under the current LEP, the site can be developed for a commercial development with a FSR of 2:1 and a building height of up to 37m. Based on the existing site area of 2,360 sqm, this would result in a building with an estimated total GFA of 4,598 sqm². Under the existing LEP provisions, Table2 illustrates the estimated total peak trips that could be generated from site assuming a FSR 2:1 commercial development.

As noted, 80% of the site area is occupied by heavy earthworks equipment. As such the remaining 20% of the site area is associated with a hardstand area that is likely to generate traffic. As such the Gross Floor Area used to calculate the total site area of 1,360 sqm. is 80% of the total site area of 1,360 sqm. GFA assumes an 11 storey building (3.5m high level), with a floor level 418 sqm GFA (assumed the same as the floor level GFA as the records and development).

proposed development)

Copyright - Parking & Traffic Consultants Pty Ltd



ITEM 4 (continued)

ATTACHMENT 1

	PARKING & TRAFFIC
	pring mean Horngh weister alice
Proposed Serviced Apartments	November 2014
388 – 392 Lane Cove Road, Macquarle Park	Issue 2

Table 2 - Calculated Existing Traffic Generation based on maximum FSR 2:1 commercial development (2014 LEP)

Usage	Weekday Peak	Measurement	Weekday Peak hour rates	Assessment	Total Peak Trips
Commercial Development (FSR 2:1 2014 LEP)	AM Peak	vehicles per 100sqm GFA	2.07 (Range 0.17-2.86)	4,598 sqm GFA	95.1 (95)
Commercial Development (FSR 2:1 2014 LEP)	PM Peak	vehicles per 100sqm GFA	1.84 (Range 0.14-1.84)	4,598 sqm GFA	84.6 (85)

The table illustrates that based on the existing land use provisions in the LEP, up to 95 vehicles may be generated by the site.

⁸ Weekday peak hour rates for commercial developments are based on rates calculated for a surveyed commercial office located in Macquerie. Park provided in within the RMS Technical Direction 13/04. The rates adopted are higher than the average trip generation rates for commercial offices which range between 0.17-2.86 in the AM Peak and 0.14 ~ 1.84 in the PM Peak.

Copyright - Parking & Traffic Consultants Pty Ltd

ATTACHMENT 1



4 Development Traffic Assessment

Maximum Development Traffic Generation Provision 4.1

City of Ryde commissioned Britzios Consulting Pty Ltd and Traffix Pty Ltd to prepare the '2031 Macquarie Park' Corridor Traffic Study' (Britzios Traffic Study). The purpose of the traffic study was to ascertain the projected growth of the Macquarie Park Corridor up to 2031 by modelling the impacts of a change in land use and an Increase in FSR to 3:1. In the context of this planning proposal, the development at 388-392 Lane Cove Road was modelled with an Increase in FSR to 3:1. The Bitzios Traffic Study recommended that the growth within the context of the study area would require the widening of Hyundai Drive to 6m to permit 2-way traffic movements.

No specific traffic estimates for the subject development site were made available in the Britzios Traffic Study. As such table 3 below represents an estimate of AM Peak and PM Peak trips that was likely modelled in the network wide traffic model assuming a FSR of 3:1 and a use consent with the current zoning (i.e. commercial).

Usage	Weekday Peak	Measurement	Weekday Peak hour rates	Assessment	Total Peak Trips
Commercial Development (FSR 3:1)	AM Peak	vehicles per 100sqm GFA	2.07 (Range 0.17-2.86)	7,431 sqm GFA	153.8 (154)
Commercial Development (FSR 3:1)	PM Peak	vehicles per 100sqm GFA	1.84 (Range 0.14-1.84)	7,431 sqm GFA	136.7 (137)

The results presented in table 3 indicate that under the Draft LEP, the site may generate up to 154 and 110 trips in the AM Peak and PM Peak retrospectively. Comparing this to the existing LEP provisions for a development utilising a FSR of 2:1 (See Table 2), this equates to an increase of 59 trips in the AM Peak and 25 trips in the PM Peak.

4.2 Planned Development Traffic Generation Provision

This planning proposal intends to develop 388-392 Lane Cove Road into a serviced apartment establishment rather than a commercial development for offices. A serviced apartment is a form of hotel, but provides additional in room facilities for guests to stay for longer periods similar to a high density residential development. High density residential developments are typically located close to accessible public transport. It may be noted that the general operation of the development is similar to a hotel.

The guide outlines that traffic generation rates associated with hotels tend to be wide ranging depending on accessibility to public transport and access by cars. As such the guide recommends surveys are undertaken for similar developments within the area to determine a suitable traffic generation rate. The development is aimed at visitors such as business persons, conference attendees and visiting families of Macquarie University accessing and staying within the Macquarie Park corridor.

Copyright - Parking & Traffic Consultants Pty Ltd

ATTACHMENT 1

	PARKING & TRAFFIC		
	King open through which also		
Proposed Serviced Apartments	November 2014		
388 – 392 Lane Cove Road, Macquarie Park	Issue 2		

Residents and guests of the development visiting the area may utilise public transport (given its proximity to the train and buses), taxis or shuttle bus services that may be provided by the development rather than commute by car.

A survey of the in/out movements during the AM Peak and PM Peak access periods was undertaken at Meriton Serviced Apartments located at 88 Talavera Road, Macquarie Park on the 13 November 2014. The development accommodates 199 apartments distributed across 2 buildings and provides approximately 60 on site car park spaces. This site was surveyed as it provides a similar level of accessibility to public transport (approximately 400m north of Macquarie University Station) to what is proposed for the STARIN at Macquarie Park (approximately 130m south of Macquarie Park Station).

The survey findings indicate that:

- 39 vehicles accessed the site during the AM Peak (8 entering; 31 exiting).
- 36 vehicles accessed the site during the PM Peak (16 entering; 20 exiting).

This indicates a similar volume of trips is generated during the AM and PM peak from this development; however the entry and exit movement split differ. This results in the following trip generation rate for each apartment:

- 0.2 trips per apartment in the AM Peak.
- 0.18 Trips per apartment in the PM Peak.

The rates indicate that the traffic generated from a serviced apartment is similar to a high density residential development. Table 4, presents the future traffic generation volumes based the proposed Serviced Apartments with provision for some commercial and retail areas in the AM and PM Peak hour.

Table 4 Future Development Traffic Generation adopting Surveyed Trip Rates

Usage	Weekday Peak	Measurement	Weekday Peak hour rates	Assessment	Total Peak Trips
Serviced Apartment	AM Peak	Trips per apartment	0.2	148 Apartments	31 (31)
	A CANAL DIST.		7.22.13.00.0	AM Peak Total	31 Trips
Serviced Apartment	PM Peak	Trips per apartment	0.18	148 Apartments	27.9 (28)
	Carlo and a second		the second second second	PM Peak Total	28 Trips

Table 4 illustrates that the proposed planned use for the site would result in up to 31 and 28 trips in the AM Peak and PM Peak hour retrospectively. Comparing this to the existing LEP provisions for a commercial development utilising a FSR of 2:1 (See Table 2), this equates to an decrease of 64 trips in the AM Peak and 57 trips in the PM Peak.

The above rates calculated take into consideration trips generated by taxis as well as shuttle buses which are provided by the development.

Copyright – Parking & Traffic Consultants Pty Ltd

ATTACHMENT 1

	PARKING & TRAFFIC	
C.	Dring means the righ which where	
Proposed Serviced Apartments	November 2014	
388 – 392 Lane Cove Road, Macquarie Park	Issue 2	

In reviewing the impact on the local road network, the above survey also indicates that during the AM Peak, the split between In and Out movement is 21% and 79% retrospectively. Whereas the PM Peak the split between in and out movement is 43% and 57% retrospectively. The split between In and Out movements was determined by counting the number of vehicles entering and exiting the development during the key peak access periods.

This indicates that the split in movements associated with serviced apartments is different to that of a commercial development.

The estimated traffic generation proposed under this planning proposal is well below the estimated traffic activity should the site be developed as a full commercial development with a FSR of 2:1 under the current LEP requirements and a FSR of 3:1 proposed under this scheme. The calculated total peak trips for each of the tested scenarios are summarised in Table 5.

Table 5 - Summary of traffic generation scenarios permissible at the development site

Usage	Assessment	AM Peak Trips	PM Peak Trips
Commercial Development (FSR 2:1 2014 LEP)	4,598 sqm GFA	95	85
Commercial Development (FSR 3:1)	7,431sqm'GFA	154	137
Serviced Apartment using survey information for a similar development	7,431 sqm GFA	31	28

4.3 Planning Considerations

Following the approval of the Planning Proposal, PTC acknowledges that in conjunction with a Development Application, the traffic and parking impacts of the development would be analyzed against the '2013 Interim Traffic Impact Assessment Process for Macquarle Park Corridor Development Applications' (TIA Guideline). The TIA Guideline sets out a 9 Step process to assist developers and consultants to identify the level of traffic and transport impacts of the development within Macquarie Park.

To identify the level of assessment the locality to the state road and trip generating scale of the development is determined.

Based on the TIA Guideline, the site development is in a locality zone "Location type 1" as it is located off Lane Cove Road (a state road). This proposal may generate up to 31 trips and 28 trips in the AM and PM Peaks respectively which results in this development being assessed as a "Development Level 2". A development in a Location Type 1 and a Development Level 2 would require an "Assessment Level 1" that requires a full network assessment. This will include consideration of all current and future proposed road connections within 800m of the site and all of the expected access points onto the RMS road network. Figure 3 below outlines the traffic generation zone on influence this project would need to assess as part of the development application.

It is acknowledged that the Britzlos Traffic Study, which covers the whole Macquarie Park Corridor, recommends Hyundai Drive is converted into a two-way street to support the fine grain street network. This will ease the traffic pressure on existing streets and Intersections as well as provide greater opportunities for mixed commercial developments and access across Macquarie Park.

© Copyright - Parking & Traffic Consultants Pty Ltd



ITEM 4 (continued)

ATTACHMENT 1

Proposed Serviced Apartments	November 2014	
388 – 392 Lane Cove Road, Macquarie Park	Issue 2	
	Parking & TRAFFIC resources	

Whilst this development will impact the adjacent road network, it is unlikely the traffic generation and trip distribution on the local network would have an 800m radius impact. The traffic and parking assessment that would be performed as part of the development application stage would therefore assess the impacts of widening of Hyundai Drive and the consequences of Implementing a two-way access resulting in a left in / left out operation at the T Intersection with Lane Cove Road and the roundabout Intersection of Hyundai Drive and Giffnock Avenue.

In summary the following key points for limiting the extent of traffic modeling to only Hyundai Drive are as follows:

- The proposed development of a serviced apartment will produce 30 vehicle movements for the AM Peak and 22 movements for the PM Peak. This is less than the permitted development (using an FSR of 2:1) and marginally more than the existing.
- Access to the proposed site is to be from Hyundai Drive at a maximum distance from the intersection of Lane Cove Road and Hyundai Drive.
- Hyundai Drive under the 2014 DCP is also proposed to change from one way to both directions, with a left-in left-out onto Lane Cove Road.

Therefore the impact of the proposed serviced apartment development is significantly less than anticipated in the Britzios Traffic Study. The proposed development intends to utilise Hyundal Drive as the entry/exit point (hence no interference with Lane Cove Road), as such the full level traffic study within 800m of the site is not required.

© Copyright - Parking & Traffic Consultants Pty Ltd

Council Attachments Page 77

ITEM 4 (continued)

ATTACHMENT 1




Figure 3 Site Development Traffic and Parking zone of Influence

Copyright - Parking & Traffic Consultants Pty Ltd



PARKING & TRAFFIC

November 2014

Issue 2

ITEM 4 (continued)

5

ATTACHMENT 1

Proposed Serviced Apartments 388 – 392 Lane Cove Road, Macquarie Park

Access and Road Widening

5.1 Vehicular Access

Under the 2014 DCP, it recommends all vehicular access is to be from secondary streets or rear lanes away from pedestrian entry into the development. Under the proposal, the driveway will be directly access from Hyundai Drive. This will result in the removal of existing accesses from Lane Cove Road.

Under the Macquarie Park Planning Proposal the existing 4.5m one way access on Hyundai Drive will be converted into a two-way access Type 3 Street as proposed under the 2014 DCP. A Type 3 Street allows for a typical 16m wide roadway which includes a 6m wide two-way road, footpaths and one side of on street parking. In addition to this, the proposal will activate the pedestrian linkage from the development to station by providing sheltered awning coverage moving pedestrians away from the kerb along Lane Cove Road.

This planning proposal seeks to bring forth the conversion of Hyundai Drive into a two-way access as part of this development.

Consultation with City of Ryde and RMS was held on the 11 November 2014 to discuss the proposal to convert Hyundai Drive as part of the development. The outcome of this discussion resulted in all parties agreeing in principle that Hyundai Drive can be converted as a two-way access road.

5.2 Sight Distance

Upon further development of the design, the slght distance requirements are described in Section 3.2 of AS2890.1 and are prescribed on the basis of the sign posted speed limit or 85th percentile vehicle speeds along the frontage road.

5.3 Car park Arrangement

The car park access arrangement will be designed in accordance with Section 2 of A52890.1 and A52890.6.

5.4 Servicing and Loading Provisions

The DCP requires garbage collection, loading service areas to be located off the existing main access way. The proposal will be assessed against the requirements within the DCP.

© Copyright – Parking & Traffic Consultants Pty Ltd

11 K 12

ITEM 4 (continued)

0

ATTACHMENT 1

Proposed Serviced Apartments 388 – 392 Lane Cove Road, Macquarie Park Issue 2

6 <u>Summary</u>

In Summary, the development of a Serviced Apartment using a FSR of 3:1 will result in less traffic being generated when compared with a the developing the site a commercial development using a FSR of 2:1. As such the proposed development would have limited impact on the adjacent road network. As such this report supports the Planning Proposal to increase the floor space ratio (FSR) from a ratio 2:1 to 3:1.

As part of this Planning Proposal, it considers widening Hyundal Drive to permit two way accesses. The traffic and parking assessment that would be performed as part of the development application stage would therefore assess the impacts of widening of Hyundai Drive and the consequences of implementing a two-way access resulting in a left in / left out operation at the T intersection with Lane Cove Road and the roundabout intersection of Hyundai Drive and Giffnock Avenue.

()

()

Copyright – Parking & Traffic Consultants Pty Ltd